New Hampshire Bird Records



Fall 2002

Vol. 21, No. 3



New Hampshire Bird Records Volume 21, Number 3 Fall 2002

Managing Editor:	Rebecca Suomala 603-224-9909 X309 <u>bsuomala@nhaudubon.org</u>
Text Editor:	Miranda Levin
Season Editors:	Pamela Hunt, Spring; William Taffe, Summer; Stephen
	Mirick, Fall; David Deifik, Winter
Art Editor:	Peg Lopata
Layout:	Kathy McBride
Promotion Manager:	Sue Covino
Subscription Manager:	Kathie Palfy
Assistants:	Jeannine Ayer, Julie Chapin, Margot Johnson, Susan
	MacLeod, Marie Neveu, Dot Soule, Jean Tasker, Tony
	Vazzano, Robert Vernon
Volunteer Opportunities	
and Birding Research:	Francie Von Mertens, Susan Story Galt
Photo Quiz:	David Donsker
Where to Bird Mapmaker	
& Coordinator:	William Taffe

New Hampshire Bird Records (NHBR) is published quarterly by the Audubon Society of New Hampshire (ASNH). Bird sightings are submitted to ASNH and are edited for publication. A computerized printout of all sightings in a season is available for a fee. To order a printout, purchase back issues, or volunteer your observations for *NHBR*, please contact the Managing Editor at 224-9909.

Published by the Audubon Society of New Hampshire

August, 2003 New Hampshire Bird Records © ASNH 2003

Printed on Recycled Paper

ii

Table of Contents

In This Issue

Table of Contents 1
About the Cover
From the Editor
Fall Season: August 1 through November 30, 2002
Reporter List
Fall Hawkwatch 2002 43
Photo Quiz Answer
New Photo Quiz
Spotlight on Pomarine Jaeger
Birding Elm Brook Park
10 Years of Banding for MAPS in New Hampton
Pawtuckaway State Park Breeding Bird Atlas55

About The Cover

The Harris's Sparrow photo on the front cover was taken by Cheryl Johnson. The bird appeared in her yard in Campton on November 16 and stayed for six days. This sparrow is normally found in the mid-western United States but is a rare vagrant in migration and winter throughout much of the country. The most recent sighting in New Hampshire was from Berlin in the winter of 2000-01, but there are no reports between that and the early 1970s when several sightings occurred. For more details on this fall's sighting see the season summary and list of sightings.

This issue is sponsored by Theodore A. Waldron in memory of his wife, Nan Turner Waldron



who was a birder, naturalist, and New Hampshire Bird Records supporter

From the Editor

by Rebecca Suomala

Bill Taffe Takes Over "Where to Bird" Articles

Bill Taffe has taken over the coordination of the "Where to Bird" articles, which will enable this to become a regular feature in *New Hampshire Bird Records*. These articles focus on birding locations in New Hampshire and provide information on what birds are found there, the best times to visit, and directions on how to get there. They are written by a variety of authors, and Bill serves as the coordinator of the articles, the author contact, and the creator of the maps that accompany each article. If you have ideas for locations you would like to see featured or are interested in writing an article on your favorite birding location, please contact Bill at wjtaffe@adelphia.net.

Volunteers Needed

New Hampshire Bird Records needs your help. Whether it's the season editors, assistants, or special feature writers, volunteers provide incredible time and skills to make the publication what it is today. Consider becoming part of this terrific crew by filling one of the openings below. Please contact me (see inside front cover) if you are interested in either of them.

Data Entry

Data entry involves typing bird sightings into the computer from hand-written or printed reports. Although you will be hearing more from us in the future about on-line data entry and other computerized options, we want to continue to provide people the option of sending in written reports, which we then enter. The ideal candidate would be able to come into Audubon House in Concord once a week for half a day and enter records into the database. Attention to detail and accuracy are critical, and at least some computer experience is required, although we will provide training on our database.

Production Assistant

This is a new position that will assist the Managing Editor on various aspects of production preparation. It will involve formatting incoming articles and graphs, collecting missing information, preparing reporter and species lists, and contacting authors to assist with deadlines. This position will work primarily on the computer and requires familiarity with different document formats and compatibility, word-processing proficiency in Word, experience creating graphs in Excel, and familiarity with email and attachments. Most work can be done from home, but occasional visits to the Concord office will be necessary for training and final production preparation.

Fall Season August 1 - November 30, 2002

by Stephen R. Mirick, Fall Editor

The fall season started in August with warm and extremely dry weather. A mid-month heat wave brought temperatures to a high of 98°F in Laconia on August 14. September brought more precipitation but the above-normal temperatures continued. Heavy rains on September 15 and 16 preceded a cold front on September 17 and an excellent Broad-winged Hawk flight across the interior of the state. Another cold front on September 22 may have been the reason for a fallout of warblers in Windham on September 23. October was cold and dry, but an interesting result of the weather pattern was extremely late fall foliage season, which peaked a full two weeks later than normal. It is not clear from the data whether this had any impact on the birds. An unprecedented sparrow fallout in early October hit a sorghum field in Concord, where over 1,600 sparrows were estimated on October 6. November saw an early start to winter with extremely cold and wet weather. Laconia saw temperatures 3 degrees colder than normal for the month and a total of 15" of snow! Normally this is the time of year when winter finches start to appear in the state; however, very few were reported this fall. A late Indigo Bunting at a feeder and a Northern Parula in November were the only noteworthy lingering species.

Final nesting data from the Tern Restoration Project on White and Seavey Islands showed continued growth with an estimated 1,687 Common Tern nests, 25 Roseate Tern nests, and a single Arctic Tern nest (see the Summer 2002 issue of *New Hampshire Bird Records*). This led to more record counts for these species during the fall season, as local birds and staging individuals swelled the population of the islands.

Without a doubt, the most extraordinary ornithological event for the fall season was the unprecedented numbers of non-storm-related shearwaters and other pelagic birds seen from shore during the fall. For a couple of weeks in late September and early October, thousands of shearwaters were reported from Cape Ann, Massachu-

setts, to the lower Maine coast. The exact reason for the presence of these birds so close to shore is a bit of a mystery, although an abundance of bait fish being driven by tuna may be part of the reason. With the large number of shearwaters, it is not surprising that were a couple of pelagic rarities, including two **Cory's Shearwaters** and several jaegers, also reported from shore.

Other rare finds for the season included a **Blue Grosbeak** in Kensington, a **Lark Sparrow** in Seabrook, and several **Dickcissels**, **Connecticut Warblers**, and **Yellow-breasted Chats**. The rare bird of the season, however, was a cooperative **Harris's Sparrow** found at a feeder in Campton.



Dickcissel by Stephen R. Mirick, 9/15/02, Yankee Fisherman's Coop., Seabrook

Loons through Cormorants

A Red-necked Grebe in Washington was an extremely early migrant, or perhaps more likely, a rare over-summering individual. A large flight of 513 migrating loons, including 453 in one hour, were counted heading south well offshore on November 16. Although the distance was too great to identify the species, it is believed that nearly all of these were Red-throated Loons because there were record numbers reported migrating past Cape Ann in Massachusetts the same day.

As noted earlier, the coastal pelagic "show" this fall was the best ever seen in New Hampshire, and the 5,900 Greater Shearwaters counted on September 28 is probably the highest total ever recorded in the state. This is in contrast to last fall, when zero shearwaters were reported for the entire season! It is also interesting to note that whale-watch boats recorded relatively low numbers of shearwaters from offshore locations such as Jeffrey's Ledge and Cashes Ledge. Also noteworthy were the



Northern Fulmar by Stephen R. Mirick

Northern Fulmars seen from shore on October 16; they were probably among the only landbased records ever recorded in New Hampshire. Sooty Shearwaters are also rarely seen from shore, and a bird on October 12 is very late for this species, which tends to head south a bit earlier than the Greater Shearwater. As a precursor to the shearwater show, Wilson's Storm-Petrels showed up along the coast in exceptional numbers during August and early September, with the 375 birds recorded along the coast on August 20 possibly representing the highestever land-based count for this pelagic species.

Lastly, Northern Gannets finished the pelagic event with several very high daily totals and some incredible shows from shore. Of the 250 counted from Hampton's North Beach on November 2, 150 birds were estimated to be swimming and diving within 100 feet of the beach!

For the second time in the last three years, a pelagic bird trip was organized that traveled to Cashes Ledge, which is located approximately 80 miles offshore. The trip traveled through New Hampshire and Massachusetts waters and tallied an impressive number of **Red Phalaropes**, Leach's Storm-Petrels, and other pelagic birds.

date	#	town	location	observer(s)
Red-th	roate	ed Loon		
08-25 11-23	1 114	Seabrook Rye	Blackwater R. n. of Rt. 286 Ragged Neck	M. Suomala A.& B. Delorey, BBC FT
Comm	on Lo	oon		
08-04	12		Magalloway R.& n. end of Lake Umbagog	M. Turner, et al.
08-20	1	Rye	Jenness Beach	M. Suomala
09-29	15	Rye	coast & Star Island	M. Suomala, R. Woodward, et al.
10-15	4	Windham	Canobie Lake	J. Williams

4

	523	Bristol Hebron	Lake Winnisquam Newfound Lake	P. Hunt J. Williams
11-16 .oon s 11-16 Pied-b 08-11 10-13 10-30	3 p. 523			J. Williams
.oon s 11-16 Pied-b 08-11 10-13 10-30	p. 523	Hebron	Namfound Laka	
11-16 Pied-b 08-11 10-13 10-30	523		Newfound Lake	J. Williams
Pied-b 08-11 10-13 10-30				
08-11 10-13 10-30	illed	Rye	NH coast	S. Mirick, J. Lawrence
10-13 10-30		Grebe		
0-30	1	Exeter	Powder House Pond	G. Prazar
	5	Concord	Turkey Pond	R. Woodward
0-30	8	Kingston	Powwow Pond	K. Folsom
	4	Salem	World End Pond	K. Folsom
0-31	10	Kingston	Powwow Pond	S. Mirick
1-14	12	Kingston	Powwow Pond	K. Folsom
1-24	1	Rye	Eel Pond	R.& M. Suomala
lorne	d Gre	ebe		
0-17	3	Newmarket	Great Bay, Bay View Dr.	S. Mirick
0-30	17	Greenland	Sunset Farm on Great Bay	S. Mirick
0-31	2	Windham	Canobie Lake	M. Harvey
1-03	6		Newfound Lake, N. Pikes Pt.	J. Williams
1-16	22		Newfound Lake	J. Williams
1-17	1	Lebanon	Wilder Dam	S. Sturup
1-29	16		Newfound Lake	J. Williams
ted-ne	ecked	l Grebe		
08-03	1	Washington	May Pond, Pillsbury St. Pk.	C. Wirzburger, L. Holton
)8-25	4	Jefferson	Cherry Pond	G. Govatski & B. Hall
)9-29	1	Rye	Star Island	M. Suomala, R. Woodward, et al.
)9-29	6	Windham	Canobie Lake	M. Harvey
0-13	1	Lebanon	Wilder Dam	S. Sturup
0-16	2	Windham	Canobie Lake	J. Williams
0-17	2	Newmarket	Great Bay, Bay View Dr.	S. Mirick
0-28	9	Littleton	Moore Dam	B. Bradley
1-03	1		Newfound Lake, N. Pikes Pt.	J. Williams
1-16	1	Bristol	Wellington St. Pk. boat ramp	J. Williams
1-28	1	Hebron	Crescent Lake	J. Williams
Northe	ern F	ulmar		
)9-22	1	Rye	whalewatch, near Isles of Shoals	R.& M. Suomala, J. Smith, S. Lerman
0-07	6		to & from Jeffreys Ledge	J. Berry, D. Green, S. Mirick
0-16	3	Rye	off Ragged Neck	A. Delorey
Cory's	Shec	ırwater		
)9-21	1	Rye	about 2 mi. offshore	S. Mirick, L. Lawrence
0.10		5	from Rye Harbor	
0-12	1	Rye	off Ragged Neck	A. Delorey
		earwater		
)8-13	25		offshore	T. Vazzano, R. Crowley,
)8-13	3	Rye	White & Seavey Is., Isles of Shoals	C. Osgood M.& R. Suomala
)9-01	42	Rye	Jeffreys Ledge	S. Sturup
)9-01)9-09	105	Seabrook	Cashes Ledge trip	S. Mirick, R. Heil, et al.

Vol. 21, No. 3 • New Hampshire Bird Records

5

date	#	town	location	observer(s)
Great	er Sh	earwater—con	tinued	
09-18	550		to & from Jeffreys Ledge	J. Berry
09-21	900	Rye	inside of Isles of Shoals	S. Mirick, J. Lawrence
09-22	150	Rye	whalewatch to Jeffreys Ledge	R.& M. Suomala, J. Smith,
				S. Lerman
09-24	500		NH coast	S. Mirick
09-26	600		Pulpit Rocks	S. Mirick, S. Abbott
09-27	1000		Great Boars Head	S. Mirick, J. O'Shaughnessy
09-28	5900		Bicentennial Park	A.& B. Delorey
09-29	700	Seabrook	Seabrook Beach	S. Mirick, J. Lawrence
10-05	60	Rye	Ragged Neck	A.& B. Delorey
10-07	5	Rye	offshore	S. Mirick, J. Berry, D. Green
10-12	144	Rye	Ragged Neck	A.& B. Delorey, BBC FT
10-16	49	Rye	Ragged Neck	A. Delorey
C	Ch	-	22	5
-		rwater		C Mini-la
09-21	4	Rye	inside Isles of Shoals	S. Mirick
09-26	4	Rye	Pulpit Rocks	S. Mirick
10-12	1	Rye	Ragged Neck	A.& B. Delorey, BBC FT
Manx	Shea	ırwater		
09-09	2	Seabrook	Cashes Ledge	S. Mirick, R. Heil, et al.
09-21	1	Rye	inside Isles of Shoals	S. Mirick
09-24	4	Rye	Ragged Neck	S. Mirick
10-12	2	Rye	Ragged Neck	A.& B. Delorey, BBC FT
		-		, , , , , , , , , , , , , , , , , , ,
		orm-Petrel		
08-01	50	Rye	Pulpit Rock	A.& B. Delorey
08-13	300		offshore	T. Vazzano, R. Crowley, C. Osgood
08-13	100	Rye	White & Seavey Is., Isles of Shoals	S. Mirick, R.& M. Suomala
08-20	175		Odiorne Pt. St. Pk.	M. Suomala
08-20	200	N. Hampton	Little Boars Head	M. Suomala
08-20	321		NH coast	S. Mirick
08-24	106	Rye	White & Seavey Is., Isles of Shoals	D. Hayward, M. Tarr
08-30	250	Rye	Pulpit Rocks & Odiorne Pt.	R.& M. Suomala
09-01	300	Rye	Jeffreys Ledge	S. Sturup
09-02	80	New Castle	Piscataqua R. between Ft. Stark & Whaleback Light	R.& M. Suomala
09-02	169	Rye	Odiorne Point St. Pk.	S. Mirick, J. Lawrence
09-09	260	Seabrook	Cashes Ledge	S. Mirick, R. Heil, et al.
09-22	120	Rye	whalewatch to Jeffreys Ledge	R.& M. Suomala, J. Smith, S. Lerman
امحط	/c 61-	rm-Dotrol		
		rm-Petrel	Cashag Ladas and visinity	S Minials D Abbatt D Hail
09-09	20	Seabrook	Cashes Ledge and vicinity	S. Mirick, D. Abbott, R. Heil, BBC FT
North	ern G	annet		
09-02	1	Rye	offshore	R.& M. Suomala
09-09	4	Seabrook	Cashes Ledge	S. Mirick, R. Heil, et al.
09-18	250		to & from Jeffreys Ledge	J. Berry
09-24	300	Rye	NH coast	S. Mirick
09-24	300	Rye	Ragged Neck, Rye Harbor St. Pk.	
09-26	200	Rye	Pulpit Rocks	S. Mirick
09-28	300	Hampton	Bicentennial Park	A.& B. Delorey

date	#	town	location	observer(s)
10-12	600	Rye	Ragged Neck	A.& B. Delorey, BBC FT
10-20	100	Hampton	Bicentennial Park	R.& M. Suomala
11-02	250	Hampton	North Beach	S. Mirick, J. Lawrence
11-23	57	Rye	Ragged Neck	A.& B. Delorey, BBC FT
Doubl	e-cre	sted Cormorant		
09-29	2150		NH coast	M. Suomala, R. Woodward, et al.
10-13	62	Bristol	Newfound Lake, Whittimore Pt.	J. Williams
10-14	500	Rye	Odiorne Point	S. Mirick, P. Lacourse, J. Lawrence
Great	Corm	norant		
08-13	2	Rye	White & Seavey Is., Isles of Shoals	M.& R. Suomala
08-21	1	Rye	Lunging Is., Isles of Shoals	R. Suomala
09-15	1	Seabrook	Hampton Harbor	R.& M. Suomala
09-29	5	Rye	Star İsland	M. Suomala, R. Woodward, et al.


Bitterns through Hawks

Most of the egrets seen feeding along the New Hampshire coast in the fall spend the evenings roosting at Plum Island in Massachusetts or Appledore Island in the state of Maine. Therefore, the highlight of the fall for herons was the discovery of a rare egret roost along Route 1 in Hampton Falls. The roost was witnessed by several birders and hosted an impressive 80 Great Egrets, 100 Snowy Egrets, an immature **Tricolored Heron**, and an immature Little Blue Heron!

Two **Eurasian Wigeon** were found on Great Bay again this fall associating with modest numbers of American Wigeon. However, a flock of Redhead was more unusual and the first fall record for this species since 1996. A large flock of Greenwinged Teal stayed for a few weeks at the Rochester wastewater treatment plant, and a large flock of Lesser Scaup was seen at the Exeter wastewater treatment plant. Bob Bradley checks the Moore Reservoir in Littleton regularly for waterfowl and often has

nothing, but he hit the jackpot with a "fallout" on October 28 when he tallied three species of scoters, Long-tailed Ducks, and Red-necked Grebes, all of which are uncommon away from the coast.

Broad-winged Hawk migration peaked on September 17 and September 18 after the passage of a cold-front, when most of the hawks passed through interior portions of the state. No significant flights of other migrating hawks were noted. See page 43 for the fall hawkwatch summary and table of hawk totals.



date	#	town	location	observer(s)
Ameri	ican B	Bittern		
08-04	1	Errol	Harpers Meadow marsh	P. Theriault, K. Olson
08-25	1	Hampton	Hampton Marsh	M. Suomala
08-25	1	Sandwich	Thompson WS	T. Vazzano, P.& G. Hoag
09-30	1	Hebron	Hebron Marsh	J. Berry, R. Quinn, et al.
11-05	1	Hampton	w. of Rt. 1A in Hampton Marsh	M. Suomala
Great	Blue	Heron		
08-01	6	Windham	Mitchell Pond	M. Harvey
08-04	6		Magalloway R. & n. end of Lake Umbagog	M. Turner, et al.
09-29	7	Rye	coast & Star Island	M. Suomala, R. Woodward, et al.
Great	Egret	r		
08-07	1	Unity	pond off Coon Brook Rd., E. Unity	C. Wirzburger
08-08	1	Sutton	Stevens Brook Marsh	C. Martin
08-10	1	Enfield	George Pond	P. Hunt
08-10	4	E. Kingston	South Rd.	D. Finch, M. Bott,
	•			R. Morales, M. Cault
08-14	1	Sandwich	Rt. 113	R. Van de Poll, T. Vazzano
08-15	6	Newmarket	Bay Rd.	S. Mirick
08-19	1	New London	Goosehole Pond	J. Kirk
08-24	27	Hampton	Rt. 1, jct. with Rt. 101	R.& M. Suomala
08-25	1	Sutton	Stevens Brook Marsh	S. Sturup
08-26	1	Dublin	Mud Pond	R.& M. Suomala
08-29	2	Madbury	Bellamy Reservoir	S. Mirick
08-31	80	Hampton Falls	Rt. 1 pond just s. of Rt. 84	R.& M. Suomala
09-08	6	New Hampton	Pemigewasset R. edge marsh	P. Cote
09-09	1	Lyndeborough	Center Rd. pond	H. Van Ham
09-11	50	Hampton Falls	Dodge Pond Roost	S. Mirick
09-16	2	Madbury	Bellamy Reservoir	S. Mirick
09-28	3	Windham	Deer Leap NA	M. Harvey
09-30	1	New London	Elkins, below Pleasant Lake	T. Tober
10-07	6	Newmarket	Bay Rd.	S. Mirick
10-12	1	Hollis	Beaver Pond off N. Pepperell Rd.	S. Mirick, J. Lawrence
Snow	y Egr	et		
08-13	19	Newmarket	Bay Rd.	S. Mirick
08-21	17	Durham	Adams Pt.	S. Mirick
08-22	1	Pinkhams Grant	Pinkham Notch	K. Eisenberg
08-24	29	Hampton	Rt. 1 at jct. with Rt. 101	R.& M. Suomala
08-30	1	Dunbarton	Everett Dam Rd.	D. Orlinski
08-30	100	Hampton Falls	off Rt. 1	S. Mirick
09-11	88	Hampton Falls	Dodge Pond Roost	S. Mirick
09-16	2	Newmarket	Bay Rd.	S. Mirick
09-29	1	Hampton	Rt. 101E pools at pumping station	M. Suomala, R. Woodward, et al.
10-12	1	Hollis	beaver pond off N. Pepperell Rd.	
10-19	1	Hampton	Hampton saltmarshes	S. Mirick
Little B	Blue H	leron		
08-30	1	Hampton Falls	Dodge Pond	S. Mirick
09-11	1	Hampton Falls	Dodge Pond roost	S. Mirick

date	#	town	location	observer(s)
Tricolo	ored H	leron		
08-20 08-31	1 1	Hampton Hampton Falls	Rt. 1A behind Little Jack's restaurant Rt. 1 pond just s. of Rt. 84	M. Suomala R.& M. Suomala
Green	Herc	n		
08-01 08-02	1 1	Windham Kensington	Mitchell Pond South Rd. residence	M. Harvey G. Gavutis, Jr.
08-02 08-04 08-10	1 1 1	E. Kingston Errol Canterbury	pond e. of Rts. 107 & 208 jct. Horseshoe Cove on Magalloway R. sod farm pond	G. Gavutis, Jr. J.& G. McKibben R. Quinn, R. Woodward,
08-31	3	Dover	Bellamy R. WMA	J. Hills, Capital Area Chapter FT M. Suomala
08-31	1	Kensington	South Rd. residence, Rt. 107	G. Gavutis,Jr.
Black	-crow	ned Night-Heron		
08-21	1	Exeter	Powder House Pond	M. Suomala
08-29	1	Exeter	Brickhouse Pond, Rt. 111	K. Prazar
08-31	1	Dover	Bellamy R. WMA	M. Suomala
09-16	1	Windham	Castle Hill Rd.	M. Harvey
09-29	1	Rye	Star Island	M. Suomala, R. Woodward, et al.
10-20	2	Exeter	downtown	S. Mirick
Turkey	y Vult	ure		
08-27	25	Conway	dump	R. Crowley
09-17	17	Goffstown	Uncanoonuc Mtns.	K. Folsom
09-28	36	Lebanon	Lebanon Airport	S. Sturup
10-04		Brentwood	Rt. 125 just n. of Kingston line	G. Gavutis, Jr.
10-06	10	Manchester	over Rt. 93	D.& B. Soule
10-23	12	Windham	Castle Hill Rd.	M. Harvey
11-24	1	New Castle	Fort Constitution	R.& M. Suomala
Snow				
09-29	315	Rye	coast & Star Island	M. Suomala, R. Woodward, et al.
09-29	51	Kensington	Dingman property, Bartlett Rd.	D. Finch
09-30	20 50	E. Kingston Gilsum	South Road Hammond Hollow	D. Finch
10-08			naminona nonow	M. Wright
		e - Blue morph		
09-29	1	Rye	Star Island	M. Suomala, R. Woodward, et al.
Canac			a	
10-03	920	Windham	Castle Hill Rd.	M. Harvey
10-04		Lyman	Dodge Pond	S. & M. Turner
10-06 10-06	354 290	Windham Gilsum	Canobie Lake Hammond Hollow	M. Harvey, B. Griffith M. Wright
Brant				-
09-29	45	Seabrook	Seabrook Beach	S. Mirick, J. Lawrence
10-08	60	Hanover	Dartmouth College campus	S. Sturup
10-20	12	Rye	Jenness Beach	R.& M. Suomala
11-13	1	Concord	water treatment plant, Hutchins St.	P. Myers

date	#	town	location	observer(s)
Wood	Duck	c C		
09-15	25	Rye	Eel Pond	R.& M. Suomala
10-15	30	Windham	Castle Hill Rd.	M. Harvey
10-22	30	E. Kingston	Great Brook, e. of Rt. 108	G.Gavutis, Jr.
10-27	7	Bridgewater	Dick Brown Pond	J. Williams
11-11	1	Kensington	Rt. 107 residence, South Rd.	G. Gavutis, Jr.
11-29	3	Windham	Cobbetts Pond	M. Harvey
Gadw	all			
10-05	1	Windham	Canobie Lake	M. Harvey
0-07	1	Windham	Canobie Lake	J. Williams
Eurasi	ian W	ligeon		
11-03	1	Stratham	Sandy Pt.	S. Mirick
11-24	2	Stratham	Sandy Pt.	S. Mirick, J. Lawrence
11-30	1	Stratham	Sandy Pt. boat launch	M. Harvey, B. Griffith
۵meri	ican V	Vigeon	Ş	57
09-29	1	Exeter	wastewater treatment plant	M. Suomala, R. Woodward,
10.10	17	G (1		et al.
10-19	17	Stratham	Sandy Pt.	A.& B. Delorey
11-24	124	Stratham	Sandy Pt.	S. Mirick, J. Lawrence
Malla				
11-24	180	Hebron	Hebron Marsh	J. Williams
11-29	260	Windham	Cobbetts Pond	M. Harvey
Blue-\	winge	d Teal		
08-29	2	Rochester	wastewater treatment plant	S. Mirick
09-07	1	Windham	Mitchell Pond	M. Harvey
09-15	2	Rye	Eel Pond	R.& M. Suomala
09-15	8	Exeter	wastewater treatment plant	R.& M. Suomala
10-04	1	Windham	Canobie Lake	M. Harvey
10-10	1	Windham	Canobie Lake	J. Williams
North	ern S	hoveler		
11-26	1	Exeter	wastewater treatment plant	R.& M. Suomala
11-30	1	Exeter	wastewater treatment plant	M. Harvey, B. Griffith
North	ern P	intail		
09-13	1	Seabrook	Seabrook Beach	S. Mirick
09-22	1	Rye	Rye Harbor St. Pk.	R.& M. Suomala, J. Smith, S. Lerman
10-09	3	Rochester	wastewater treatment plant	S. Mirick
10-19	3	Exeter	wastewater treatment plant	A.& B. Delorey
11-18	2	Kingston	Powwow Pond	M. Harvey
11-26	1	Exeter	wastewater treatment plant	R.& M. Suomala
11-30	1	Kensington	Dingman property, Bartlett Rd.	D. Finch, M. Bott
	-win	ged Teal		
08-29	1-wing 1	Rochester	wastewater treatment plant	S. Mirick
	28	Seabrook	Seabrook Beach	S. Mirick
		Seabrook	Seabrook Beach	S. Mirick, J. Lawrence
09-13	- 20	~ • • • • • • • • • •		
09-13 09-29	20 15	Windham	Canobie Lake	M. Harvey
09-13 09-29 10-04	15	Windham Rochester	Canobie Lake wastewater treatment plant	M. Harvey S. Mirick
09-13 09-29		Windham Rochester Windham	Canobie Lake wastewater treatment plant Canobie Lake	M. Harvey S. Mirick J. Williams

date	#	town	location	observer(s)
11-01	178	Rochester	wastewater treatment plant	S. Mirick
11-21	50	Rochester	wastewater treatment plant	S. Mirick
11-24	7	Exeter	wastewater treatment plant	S. Mirick, J. Lawrence
11-26	7	Rochester	wastewater treatment plant	S. Mirick
Ring-r	necke	d Duck		
08-04	5	Errol	Mile Long Pond	P. Theriault, K. Olson
09-16	1	Rochester	wastewater treatment plant	S. Mirick
09-29	1	Holderness	fields & wetlands s. of Rt. 175A	J. Williams
10-11	18	Derry	Derry Village marsh	A.& B. Delorey
10-18	170	Moultonborough	Unsworth Preserve	T. Vazzano
11-04	35	Concord	Long Pond reservoir	P. Niswander
11-19	285	Salem	World End Pond	K. Folsom
11-27	6	Salem	World End Pond	K. Folsom
Great	er Sco	aup		
09-25	5	Newmarket	Great Bay, Bay View Dr.	S. Mirick
11-11	8	Franklin	Webster Lake	P. Hunt
11-17	10	Lebanon	Wilder Dam	S. Sturup
11-20	1	Windham	Cobbetts Pond	M. Harvey
11-24	300	Stratham	Sandy Pt.	S. Mirick
Lesser	r Scau	νp		
09-25	2	Newmarket	Great Bay, Bay View Dr.	S. Mirick
09-29	1	Exeter	wastewater treatment plant	M. Suomala, R. Woodward, et al.
09-29	1	Exeter	wastewater treatment plant	A.& B. Delorey
10-29	1	Rochester	trails at Pickering Ponds	S. Mirick
11-15	4	Rochester	wastewater treatment plant	S. Mirick
11-18	34	Exeter	wastewater treatment plant	M. Harvey
11-22	1	Newmarket	Great Bay, Bay View Dr.	S. Mirick
11-23	8	Gilford	Lily Pond	P. Hunt, et al., Chapter FT
11-26	7	Rochester	wastewater treatment plant	S. Mirick
11-26	26	Exeter	wastewater treatment plant	R.& M. Suomala
Scaup	sp.			
10-01	5	Jefferson	Cherry Pond	R. Quinn, J. Berry, et al.
10-28	1	Littleton	Moore Dam	B. Bradley
Comm	10n Ei	der		
08-07	65	Rye	White & Seavey Is., Isles of Shoals	D. Hayward, K. Bixler
08-21	160	Rye	Lunging Is., Isles of Shoals	R. Suomala
Harle	quin I	Duck		
11-17	•	Rye	Ragged Neck	D. Donsker, M. Resch
Surf S	coter			
08-30	1	Rye	Wallis Sands State Beach	R.& M. Suomala
09-29	40	Seabrook	Seabrook Beach	S. Mirick, J. Lawrence
10-05	1	Windham	Canobie Lake	M. Harvey
10-12	25	Rye	Ragged Neck	A.& B. Delorey, BBC FT
10-28	9	Littleton	Moore Dam	B. Bradley
White	-wing	jed Scoter		
08-20	1	Rye	Jenness Beach	M. Suomala
08-20	6	N. Hampton	N. Hampton State Beach	M. Suomala

date	#	town	location	observer(s)	
White	-wind	ged Scoter—conti	inued		
09-12	5	Littleton	small pond by Rt. 93	S. Turner	
09-13	17	Seabrook	Seabrook Beach	S. Mirick	
09-24	30	Rye	Rye Harbor St. Pk.	M.Suomala	
09-29	30	Seabrook	Seabrook Beach	S. Mirick, J. Lawrence	
10-12	40	Rye	Ragged Neck	A.& B. Delorey, BBC FT	
10-28	40	Littleton	Moore Dam	B. Bradley	
Black	Scote	er			
08-30	1	N. Hampton	N. Hampton State Beach	S. Mirick	
10-12	15	Rye	Ragged Neck	A.& B. Delorey, BBC FT	
10-19	9	Littleton	Moore Reservoir	R. Quinn	
10-19	7	Greenland	Sunset Landing	A.& B. Delorey	
10-22	5	Lebanon	Wilder Dam	S. Sturup	
10-23	2	Moultonborough	Squam Lake	T. Vazzano	
10-28	220	Littleton	Moore Dam	B. Bradley	
10-30	3	Greenland	Sunset Farm on Great Bay	S. Mirick	
Long-	tailed	Duck			
10-28	8	Littleton	Moore Dam	B. Bradley	
10-30	10	Greenland	Sunset Farm on Great Bay	S. Mirick	
Buffle	head				
10-18	1	Moultonborough	Unsworth Preserve	T. Vazzano	
10-21	2	Concord	Horseshoe Pond	R.& M. Suomala	
10-22	12	Newmarket	Great Bay, Bay View Dr.	S. Mirick	
10-29	25	Newmarket	Great Bay, Bay View Dr.	S. Mirick	
10-30	40	Greenland	Sunset Farm on Great Bay	S. Mirick	
11-09	18	Windham	Cobbetts Pond	M. Harvey	-(
11-16	2	Hebron	Hebron Marsh	J. Williams	
11-17	5	Hanover	Ledyard Bridge	S. Sturup	
11-23	5	Belmont	Lake Winnisquam	P Hunt, et al., Chapter FT	
Comm	10n G	oldeneye			
08-04	6	, -	Magalloway R.& n. end of L. Umbagog	M. Turner, et al.	
10-20	1	Hebron	Hebron Marsh	J. Williams	
10-31	2	Gilmanton	Crystal Lake	W. Arms	
11-03	5	Stratham	Sandy Pt.	S. Mirick	
11-09	44	5 traditant	Lake Winnisquam	P. Hunt	
11-16	15	Hebron	Hebron Marsh	J. Williams	
11-20	15	Windham	Cobbetts Pond	M. Harvey	
11-30	18	Stratham	Sandy Pt. boat launch	M. Harvey, B. Griffith	
Barro	w's G	oldeneye			
11-09	1	Laconia	Shore Drive, Lake Winnisquam	P. Hunt	
11-07	1	Belmont	Lake Winnisquam	P. Hunt, et al., Chapter FT	
11-30	1	Stratham	Sandy Pt. boat launch	M. Harvey, B. Griffith	
		Strathom	Chanmana Landin -	S. Miniala	
11-08	16 25	Stratham Tilton	Chapmans Landing	S. Mirick	
11-09	25	Tilton	Silver Lake	P. Hunt	
11-11 11-19	18 17	Windham	Connecticut R., Hanover/Lyme Canobie Lake	S. Sturup M. Harvey	
11-19	28	vv IIIuIIaIII	Silver Lake	P. Hunt, et al., Chapter FT	
11-23	11	Hebron	Hebron Marsh	J. Williams	

10-05 11-03		erganser		
10-05 11-03 11-09				
	45	Laconia	Bartlett Beach, Lake Winnisquam	P. Hunt
11 00	20	Bristol	Wellington St. Pk.	J. Williams
11-02	118	Tilton	Lake Winnisquam	P. Hunt
11-16	25	Holderness	White Oak Pond	J. Williams
11-23	87		Silver Lake	P. Hunt, et al. Chapter FT
11-28	200	Holderness	Squam lake	J. Williams
11-30	200	Laconia	Opechee Bay	J. Williams
		ed Merganser	Specific Day	
09-22	1	Rye	Rye Harbor St. Pk.	R.& M. Suomala, J. Smith,
		J *	5	S. Lerman
10-10	1	Windham	Canobie Lake	J. Williams
10-30	20	Greenland	Sunset Farm on Great Bay	S. Mirick
11-24	<u>90</u>	Hampton	Bicentennial Pk.	R.& M. Suomala
		-	Dicentennia i k.	Rice M. Buomana
Ruddy				
09-29	4	Exeter	wastewater treatment plant	M. Suomala, R. Woodward et al.
10-09	3	Rochester	wastawatar treatment plant	S. Mirick
10-09	2 2		wastewater treatment plant Powwow Pond	S. Mirick
		Kingston	I OWWOW I ONU	5. WHILER
Ospre	-			
08-04	15	Errol		Friends of Umbagog
				Volunteers
09-12	8	Rye	West Rd.	B.& H. Blanchard
)9-14	14	Peterborough	Pack Monadnock	I. MacLeod, et al.
)9-17	9	Epsom	Fort Mtn.	I. MacLeod, R. Suomala
)9-18	9	Peterborough	Pack Monadnock	K. Folsom, et al.
11-02	1	Windham	Canobie Lake	M. Harvey
11-05	1	Salem	World End Pond	K. Folsom
Bald E	aale			
08-04	-ugic 7	Errol	Lake Umbagog	Friends of Umbagog
00-04	/	LIIUI	Lake Olloagog	Volunteers
10 10	2	Lumon	Dodgo Dond	
08-28	3	Lyman	Dodge Pond Fort Mtn	S.& M. Turner
)9-17	2	Epsom	Fort Mtn.	I. MacLeod, R. Suomala
09-18	2	Peterborough	Pack Monadnock	K. Folsom, et al.
10-12	2	Moultonborough	Little Loon Is., Squam Lake	T. Vazzano, R. Ridgely
10-22	2	Chatham	Green Hill Rd.	R. Crowley
North	ern H	arrier		
08-24	1	Hampton	Hampton Marsh	R. Woodward
08-25	2	Jefferson	Cherry Pond	D. Govatski
08-27	1	Plymouth	Pine Gate Rd.	R. Williams
08-31	4	Whitefield	Whitefield Airport	J. Kelly, D. Govatski
09-14	2	Peterborough	Pack Monadnock	I. MacLeod, et al.
09-17	2	Epsom	Fort Mtn.	I. MacLeod, R. Suomala
09-18	2	Peterborough	Pack Monadnock	K. Folsom, et al.
11-17	1	Lebanon	Wilder Dam	S. Sturup
Sharp	-shin	ned Hawk		
09-14	5	Peterborough	Pack Monadnock	I. MacLeod, et al.
	11	Epsom	Fort Mtn.	I. MacLeod, R. Suomala
09-17		Peterborough	Pack Monadnock	K. Folsom, et al.

date	#	town	location	observer(s)
Sharp-	shinı	ned Hawk—cor	ntinued	
09-27	3	Gilsum	Hammond Hollow	M. Wright
10-14	27	Rye	Odiorne Pt. hawkwatch	S. Mirick, P. Lacourse, et al.
Сооре	r′s He	awk		
08-01	3	Windham	Mitchell Pond	M. Harvey
09-18	3	Peterborough	Pack Monadnock	K. Folson, et al.
Northe	ern G	oshawk		
09-17	1	Chichester	Smith Sanborn Rd.	M.Suomala
09-23	1	Sandwich	Smarts Brook, WMNF	J. Williams
10-07	1	Concord	Loudon Rd., behind Concord PO	M. Suomala
11-02	1	Windham	Castle Hill Rd.	M. Harvey
11-11	1	Kensington	Rt. 107 residence	G. Gavutis, Jr.
Red-sh	مىاط	ered Hawk		,
08-18	1	Kensington	South Rd. residence	G. Gavutis, Jr.
09-01	1	Hopkinton	Chase WS	R. Woodward
09-01	2	Kensington	South Rd. residence, Rt. 107	G. Gavutis, Jr.
10-13	$\frac{2}{2}$	Sandwich	Thompson WS	T. Vazzano, R. Ridgely
11-08	1	Windham	Castle Hill Rd.	M. Harvey
11-26	1	Kensington	South Rd. residence, Rt. 107	G. Gavutis, Jr.
		-	bouti Ru. residence, Rt. 107	0. Ouvulis, 51.
		ged Hawk		
		Peterborough	Pack Monadnock	I. MacLeod, et al.
09-17 1	939	Peterborough	Pack Monadnock	S. Mirick, D.& L. Stokes,
00 17 0	0.55	г		F. Von Mertens
09-17 2		Epsom	Fort Mtn.	I. MacLeod, R. Suomala
09-18 2		Peterborough	Pack Monadnock	K. Folsom, et al.
10-14	2	Rye	Odiorne Pt. hawkwatch	S. Mirick, P. Lacourse, et al.
Red-ta	iled	Hawk		
10-05	12	Windham	Castle Hill Rd.	M. Harvey
Rough	-legg	jed Hawk		
11-10	1	Rye	n. of Ragged Neck	S. Mirick, BBC FT
Americ	an K	Cestrel		
	2	Lyme	Rt. 10	S. Sturup
08-31			Pack Monadnock	I. MacLeod, et al.
08-31 09-14	5	Peterborough		
	5	Peterborough Peterborough	Pack Monadnock	K. Folsom, et al.
09-14 09-18		Peterborough Peterborough Windham		
09-14 09-18 10-05	5 3	Peterborough	Pack Monadnock	K. Folsom, et al.
09-14 09-18 10-05 Merlin	5 3 2	Peterborough Windham	Pack Monadnock Castle Hill Rd.	K. Folsom, et al. M. Harvey
09-14 09-18 10-05 Merlin 08-04	5 3 2 2	Peterborough Windham Errol	Pack Monadnock Castle Hill Rd. Sweet Meadow marsh	K. Folsom, et al.M. HarveyP. Theriault, K. Olson
09-14 09-18 10-05 Merlin 08-04 08-04	5 3 2 2 4	Peterborough Windham Errol Errol	Pack Monadnock Castle Hill Rd. Sweet Meadow marsh downtown Errol Village	K. Folsom, et al.M. HarveyP. Theriault, K. OlsonC. Martin
09-14 09-18 10-05 Merlin 08-04	5 3 2 2	Peterborough Windham Errol	Pack Monadnock Castle Hill Rd. Sweet Meadow marsh	K. Folsom, et al. M. Harvey P. Theriault, K. Olson C. Martin R. Quinn, J. Hills,
09-14 09-18 10-05 Merlin 08-04 08-04	5 3 2 2 4	Peterborough Windham Errol Errol	Pack Monadnock Castle Hill Rd. Sweet Meadow marsh downtown Errol Village	K. Folsom, et al.M. HarveyP. Theriault, K. OlsonC. MartinR. Quinn, J. Hills,R. Woodward, Capital Area
09-14 09-18 10-05 Merlin 08-04 08-04 08-10	5 3 2 2 4 1	Peterborough Windham Errol Errol Canterbury	Pack Monadnock Castle Hill Rd. Sweet Meadow marsh downtown Errol Village sod farm	K. Folsom, et al. M. Harvey P. Theriault, K. Olson C. Martin R. Quinn, J. Hills, R. Woodward, Capital Area Chapter FT
09-14 09-18 10-05 Merlin 08-04 08-04 08-10	5 3 2 2 4 1	Peterborough Windham Errol Errol Canterbury Pittsburg	Pack Monadnock Castle Hill Rd. Sweet Meadow marsh downtown Errol Village sod farm First Connecticut lake	 K. Folsom, et al. M. Harvey P. Theriault, K. Olson C. Martin R. Quinn, J. Hills, R. Woodward, Capital Area Chapter FT E. Nielsen
09-14 09-18 10-05 Merlin 08-04 08-04 08-04 08-22 08-22 08-23	5 3 2 4 1 1	Peterborough Windham Errol Errol Canterbury Pittsburg Lyman	Pack Monadnock Castle Hill Rd. Sweet Meadow marsh downtown Errol Village sod farm First Connecticut lake Dodge Pond	 K. Folsom, et al. M. Harvey P. Theriault, K. Olson C. Martin R. Quinn, J. Hills, R. Woodward, Capital Area Chapter FT E. Nielsen S.& M. Turner
09-14 09-18 10-05 Merlin 08-04 08-04 08-04 08-10 08-22 08-22 08-23 08-30	5 3 2 4 1 1 1 1	Peterborough Windham Errol Errol Canterbury Pittsburg Lyman Rye	Pack Monadnock Castle Hill Rd. Sweet Meadow marsh downtown Errol Village sod farm First Connecticut lake Dodge Pond off Rt. 1A	 K. Folsom, et al. M. Harvey P. Theriault, K. Olson C. Martin R. Quinn, J. Hills, R. Woodward, Capital Area Chapter FT E. Nielsen S.& M. Turner S. Mirick
09-14 09-18 10-05 Merlin 08-04 08-04 08-04 08-22 08-22 08-23	5 3 2 4 1 1	Peterborough Windham Errol Errol Canterbury Pittsburg Lyman	Pack Monadnock Castle Hill Rd. Sweet Meadow marsh downtown Errol Village sod farm First Connecticut lake Dodge Pond	 K. Folsom, et al. M. Harvey P. Theriault, K. Olson C. Martin R. Quinn, J. Hills, R. Woodward, Capital Area Chapter FT E. Nielsen S.& M. Turner

date	#	town	location	observer(s)
Peregr	ine F	alcon		
08-03	1	Rye	White & Seavey Is., Isles of Shoals	D. Hayward, K. Bixler, S. Elliot
08-21	1	Rye	White & Seavey Is., Isles of Shoals	D. Hayward
08-24	1	Seabrook	Hampton Harbor	R.& M. Suomala
09-13	1	Franklin	downtown	P. Hunt
09-26	1	Concord	NH Statehouse	C. Martin
10-05	3		NH coast	A.& B. Delorey
10-07	1	Gilmanton	Frisbey Hill Rd., Rt. 107	J. Stockwell
10-20	1	Exeter	Powder House Pond	S. Mirick
11-01	1	Concord	Main St.	J. Kanter
11-01	1	Rochester	wastewater treatment plant	S. Mirick
11-09	1	Stratham	Sandy Pt.	A.& B. Delorey
11-15	1	Dover	Spaulding Tpk.	S. Mirick

Grouse through Terns

The now-famous **Sandhill Crane** continued from the summer season and through the fall from along the Connecticut River in Monroe. This individual has now returned each year since the summer of 1999. A determined group of birders, with the assistance of a trained "bird" dog, were able to find seven Sora in the marshes along the Squamscott River on September 29, while Mike Harvey surveyed some local marshes with a tape recorder and found good numbers of Virginia Rail in Windham on August 1. **Common Moorhen** is a declining species in the northeast, so a bird found in Northfield on September 15 was a rare find.

Shorebird rarities for the fall include the **Red Phalaropes** mentioned earlier, two inland **Baird's Sandpipers**, and, for the second summer in a row, over-summering Purple Sandpipers out on the Isles of Shoals. The Dunlin concentration along Seabrook Beach was exceptional this fall, peaking at 1,000 birds in early November and including some lingering Western, Semipalmated, and White-rumped Sandpipers.

Although regularly seen in Massachusetts, jaegers are rarely reported from New Hampshire. The fall of 2002 saw large numbers of **Pomarine** and **Parasitic Jaegers**, including several land-based reports. The 16 jaegers reported this fall is more than the

total recorded in fall migration over the last 12 years combined! Five Pomarine Jaegers were seen on one boat trip, two clearly in New Hampshire waters, and three additional ones that were probably not in state waters so do not appear in the listing below.

The tern re-introduction program on White and Seavey Islands continues to exert a tremendous impact on the number of fall tern sightings, and, while there were no large concentrations along the coast, the numbers reported from the islands were astounding.



Baird's Sandpiper by Stephen R. Mirick, 8/27/02, Jenness Beach

he tab	ole or	n the right	Fall Season	Common	Terns	Roseate Terns
ustra	tes p	eak fall counts	1997	36		1
om W	/hite	and	1998	120)	6
avev	Isla	nds for the	1999	500		40
-		years:	2000	1,00		11
	orur	years.	2000	2,00		83
			2002	5,50	0	113
e	#	town	location		obser	ver(s)
uce	Gro	use				
24	2	Beans Grant	Cloudland Bog, Mt.	Jackson	D. Go	
29	5	Beans Grant	near Mizpah Hut		D. Go	vatski, C. Bretton
d Tu	Jrke	y				
05	14	Jefferson	Rt. 115 & Cherry Po	ond overlook	D. Go	vatski
07	20	Enfield	field near Rt. 89		B. Cur	tiss
2	8	Newmarket	Bay Rd.		H.& J.	Chary
24	19	Gilsum	Hammond Hollow		M. Wr	
80	15	E. Kingston	near Rts. 107 & 108	jct.	G. Gav	vutis, Jr.
ini	a Ra	il				
)1	7	Windham	Mitchell Pond		M. Ha	
9	2	Stratham	Squamscott R. mars	hes	S. Mir	ick, G. Gavutis, et al
a						
15	1	Exeter	wastewater treatmer	nt plant	R.& M	I. Suomala
22	1	Rye	Eel Pond			I. Suomala, J. Smith,
	_	a .				erman
.9	7	Stratham	Squamscott R. mars			ick, G. Gavutis, et al
)6)7	1	Exeter Concord	wastewater treatmer Horseshoe Pond	it plant	M. Ha R. Suc	rvey, B. Griffith
			Horseshoe Folia		R. Suu	illala
		loorhen		1.0.10	D II	
5	1	Northfield	marsh near "Deadw	ood Pond"	P. Hun	t
eric	an C	Coot				
30	4	Kingston	Powwow Pond		K. Fol	
31	5	Kingston	Powwow Pond		S. Mir	
24	1	Exeter	Powder House Pond		S. Mir	
26	1	Rochester	wastewater treatmen	nt plant	S. Mir	ICK
	ll Cr				_	
17	1	Monroe	Plains Rd., Rt. 135		E. Em	ery, J.Cate
ck-ł		ed Plover				
-24	85	Seabrook	Hampton Harbor			I. Suomala
-30	25	Rye	Rt. 1A bridge at Odi	iorne Pt.		I. Suomala
30	50	Seabrook	harbor			I. Suomala
16	2	Madbury	Bellamy Reservoir		S. Mir	
27	100	Seabrook	Seabrook Beach			ick, J. Lawrence
)2	40	Seabrook	Seabrook Beach			ick, J. Lawrence
24	5	Seabrook	Hampton Harbor		к.& М	I. Suomala
		Golden-Plover			0.15	. ,
06	2	Hampton	Hampton Harbor		S. Mir	
13	1	Portsmouth	Pease Int'l. Tradepo	rt	S. Mir	ICK

16

date	#	town	location	observer(s)
09-29	7	Rye	Star Island	M. Suomala, R. Woodward, et al.
10-17	1	Durham	Moore fields, Rt. 155A	S. Mirick
10-20	1	Durham	Rt. 155A fields	R.& M. Suomala
Semip	alma	ted Plover		
08-13	30	Rye	Rye Ledges	S. Mirick
08-20	40	Hampton	Landing Rd. pools	M. Suomala
)8-20	100	Rye	Odiorne Pt. St. Pk.	M. Suomala
08-23	60	Hampton	Hampton Harbor	M. Suomala
11-02	40	Seabrook	Seabrook Beach	S. Mirick, J. Lawrence
11-10	11	Seabrook	Seabrook Beach	S. Mirick
Cillde	er			
)8-28	12		Pemigewasset R. along Rt. 3	J. Williams
08-30	6		Pemigewasset R. along Rt. 3	J. Williams
09-01	12	Ashland	Pemigewasset R. by White Mtn. CC	
)9-14	16	Windham	Canobie Lake	M. Harvey
10-17	90	Durham	Moore fields, Rt. 155A	S. Mirick
11-01	4	Rochester	wastewater treatment plant	S. Mirick
Freat	or Yol	llowlegs	ľ	
)8-23	1	Pittsburg	First Connecticut Lake	E. Nielsen
09-02	3	Exeter	wastewater treatment plant	M.& G. Prazar
)9-02)9-08	1	Ashland	Pemigewasset R. by White Mtn. CC	
)9-08)9-29	6			
19-29	0	Exeter	wastewater treatment plant	M. Suomala, R. Woodward, et al.
10-03	4	Northumberland	Upper Ammonoosuc R., Groveton	R. Quinn, et al.
0-09	20	Madbury	Bellamy Reservoir	S. Mirick
0-10	4	Windham	Canobie Lake	J. Williams
10-17	1	Durham	Moore fields, Rt. 155A	S. Mirick
0-20	1	Seabrook	Hampton Harbor	R.& M. Suomala
.esser	Yello	owlegs		
08-06	4	Rye	White & Seavey Is., Isles of Shoals	D. Hayward, S. Elliot
)8-30	2	-	Pemigewasset R. along Rt. 3	J. Williams
)9-02	1	Exeter	wastewater treatment plant	M.& G. Prazar
)9-08	1	Ashland	Pemigewasset R. by White Mtn. CC	J. Williams
)9-14	2	Windham	Canobie Lake	M. Harvey
09-21	1	Ashland	Pemigewasset R. by White Mtn. CC	
)9-29	2	Exeter	wastewater treatment plant	M. Suomala, R. Woodward,
10.00	2	Madhur		et al.
10-09	2	Madbury	Bellamy Reservoir	S. Mirick
10-26	3	Rochester	wastewater treatment plant	S. Mirick
		ndpiper		
08-21	3	Pittsburg	East Inlet Rd.	E. Nielsen
09-07	4	Ashland	Pemigewasset R. by White Mtn. CC	J. Williams
09-08	7	Ashland	Pemigewasset R. by White Mtn. CC	J. Williams
09-14	2	Windham	Canobie Lake	M. Harvey
09-21	4	Ashland	Pemigewasset R. by White Mtn. CC	J. Williams
09-29	2	Exeter	wastewater treatment plant	M. Suomala, R. Woodward,
10 10	1	Chaster	Hillside Haven	et al.
10-10	1	Chester		A. Delorey
10-17	1	Kensington	Rt. 107 residence, South Rd.	G. Gavutis

date	#	town	location	observer(s)
Willet	•			
09-06	3	Hampton	Hampton Harbor	S. Mirick
Spotte	ed Sa	ndpiper		
08-08	20	Rye	White & Seavey Is., Isles of Shoals	D. Hayward, K. Bixler
09-01	6	Ashland	Pemigewasset R., R.R. trestle	J. Williams
09-02	3	Exeter	wastewater treatment plant	M.& G. Prazar
09-02	2	Ashland	Pemigewasset R. by White Mtn. CC	
09-13	5	Temple	Condry Rd. off Rt. 101	B. Harris, et al.
09-13	2	Windham	Canobie Lake	M. Harvey
10-11	2	Windham	Canobie Lake	J. Williams
		Sandwich		
10-12	1	Rochester	Squam Lake	T. Vazzano, R. Ridgely
10-24	1		wastewater treatment plant	S. Mirick
11-18	1	Exeter	wastewater treatment plant	M. Harvey
Whim	brel			
08-01	11	Seabrook	mussel beds	A.& B. Delorey
08-04	26	Rye	White & Seavey Is., Isles of Shoals	D. Hayward, K. Bixler, S. Elliot
08-20	18	Rye	White & Seavey Is., Isles of Shoals	D. Hayward
08-23	14	Hampton	Hampton Harbor	M. Suomala
09-06	4	Seabrook	Hampton Harbor	S. Mirick
	-			5. miller
		Godwit		
08-13	1	Seabrook	mussel beds	T. Vazzano, R. Crowley, C. Osgood
08-24	4	Seabrook	Hampton Harbor	R.& M. Suomala
09-02	2	Seabrook	Hampton Harbor	R.& M. Suomala
09-03	3	Seabrook	mussel beds	T. Vazzano, R. Crowley
Ruddy	v Turn	stone		
08-04	83	Rye	White & Seavey Is., Isles of Shoals	D. Hayward, K. Bixler,
	_	-		S. Elliot
08-09	6	Rye	Foss Beach	A.& B. Delorey
08-10	8	Rye	Star Island, Isles of Shoals	J. Kirk
08-12	35	Rye	White Island	S. Mirick, R.& M. Suomala
08-20	2	Rye	Rye Ledges	M. Suomala
08-20	85	Rye	White & Seavey Is., Isles of Shoals	D. Hayward
08-23	4	Hampton	Hampton Harbor	M. Suomala
Red K	not			
08-06	2	Rye	White & Seavey Is., Isles of Shoals	D. Hayward, S. Elliot
08-09	4	Rye	White & Seavey Is., Isles of Shoals	E. Masterson, J. Kanter
08-24	2	Seabrook	Hampton Harbor	R.& M. Suomala
09-02	4	Seabrook	Hampton Harbor	R.& M. Suomala
09-03	8	Seabrook	mussel beds	T. Vazzano, R. Crowley
09-14	7	Seabrook	mussel beds	A.& B. Delorey
Sande				
Sanae 08-13	150	Duo	Pue Ladges	S Miriak
		Rye	Rye Ledges	S. Mirick
08-20	10	Rye	Jenness Beach	M. Suomala
09-29	225	Hampton	Bicentennial Park	M. Suomala, R. Woodward,
09-29	62	Rye	Jenness Beach	et al. M. Suomala, R. Woodward,

date	#	town	location	observer(s)
10-20	200	Rye	Jenness Beach	R.& M. Suomala
Semip	alma	ted Sandpiper		
08-20	25	Rye	Jenness Beach	M. Suomala
08-20	60	Rye	Odiorne Pt. State Park	M. Suomala
08-22	3	Pittsburg	First Connecticut Lake	E. Nielsen
08-23	100	Hampton	Hampton Harbor	M. Suomala
08-23	425	Exeter	Swazey Park	S. Mirick
08-30	8	Salem	World End Pond	K. Folsom
08-30	100	Hampton	Rt. 101E pools by pump station	R.& M. Suomala
09-02	200	Hampton	Rt. 101E pools by pump station	R.& M. Suomala
09-07	2	Ashland	Pemigewasset R. by White Mtn. CC	J. Williams
09-29	20	Hampton	Bicentennial Park	M. Suomala, R. Woodward, et al.
10-27	11	Seabrook	Seabrook Beach	S. Mirick, J. Lawrence
11-02	6	Seabrook	Seabrook Beach	S. Mirick, J. Lawrence
11-10	1	Seabrook	Seabrook Beach	S. Mirick
Weste	rn So	ndpiper		
09-02	1	Hampton	Henry's Pool, Rt. 101E by pumphouse	S. Mirick, J. Lawrence
11-02	1	Seabrook	Seabrook Beach	S. Mirick, J. Lawrence
Least	Sand	piper		
08-07	12	Rye	White & Seavey Is., Isles of Shoals	D. Hayward, K. Bixler
08-17	40	Exeter	wastewater treatment plant	P. Hunt
08-20	4	Rye	Jenness Beach	M. Suomala
08-23	10	Hampton	Hampton Harbor	M. Suomala
08-23	100	Exeter	Swazey Park	S. Mirick
08-28	17		Pemigewasset R. along Rt. 3	J. Williams
09-01	6	Ashland	Pemigewasset R., R.R. trestle	J. Williams
09-07	17	Ashland	Pemigewasset R. by White Mtn. CC	J. Williams
09-14	10	Windham	Canobie Lake	M. Harvey
09-21	4	Ashland	Pemigewasset R. by White Mtn. CC	J. Williams
09-28	5	Windham	Deer Leap NA	M. Harvey
10-15	1	Windham	Canobie Lake	J. Williams
	-rumj	oed Sandpiper		
08-01	4	Rye	White & Seavey Is., Isles of Shoals	D. Hayward, K. Bixler, S. Elliot
08-10	1	Rye	White & Seavey Is., Isles of Shoals	E. Masterson, J. Kanter
09-02	1	Exeter	wastewater treatment plant	M.& G. Prazar
11-02	1	Seabrook	Seabrook Beach	S. Mirick, J. Lawrence
11-10	1	Seabrook	Seabrook Beach	S. Mirick
	s San	dpiper		
08-25	1	Rye	Rye Harbor St. Pk. off n. side of Ragged Neck	M. Suomala
08-25	1	Ashland	sandbar along Pemigewasset R.	J. Williams
08-27	2	Rye	Jenness Beach	S. Mirick
09-08	1	Windham	Canobie Lake, nw. corner w. of Hayes Hart Rd.	M. Harvey, B. Griffith
Pector	al Sa	ndpiper	· · · · · · · · · · · · · · · · · · ·	
09-03	2	Windham	Castle Hill Rd.	M. Harvey
	-			

date	#	town	location	observer(s)
09-15	2	Exeter	wastewater treatment plant	R.& M. Suomala
09-29	2	Exeter	wastewater treatment plant	A.& B. Delorey
10-04	5	Windham	Canobie Lake	M. Harvey
10-09	4	Rochester	wastewater treatment plant	S. Mirick
10-17	12	Conway	Sherman Farm, E. Conway Rd.	R. Crowley
10-17	5	Durham	Moore fields, Rt. 155A	S. Mirick
10-19	2	Exeter	wastewater treatment plant	A.& B. Delorey
10-20	8	Durham	Rt. 155A fields	R.& M. Suomala
10-24	6	Rochester	wastewater treatment plant	S. Mirick
10-31	1	Stratham	Chapmans Landing	S. Mirick
11-01	2	Meredith	behind Meredith Shopping Center	T. Vazzano
11-01	2	Rochester	wastewater treatment plant	S. Mirick
11-15	1	Rochester	wastewater treatment plant	S. Mirick, O. Spaulding
Purpl	e San	dpiper	L	
08-01	2		White & Seavey Is., Isles of Shoals	D. Hayward, K. Bixler, S. Elliot
08-12	1	Rye	White Is.	S. Mirick, R.& M. Suomala
11-17	40	Rye	Ragged Neck	D. Donsker, M. Resch
11-24	30	Hampton	Hampton Beach St. Pk.	R.& M. Suomala
Dunli				
09-15		Hampton	Rt. 101E pools at pump station	R.& M. Suomala
09-15	1	Hampton	Bicentennial Park	
09-29	10	Hampton	Bicemenniai Faik	M. Suomala, R. Woodward, et al.
09-29	1	Rye	Jenness Beach	M. Suomala, R. Woodward, et al.
10-18	30	Rye	Jenness Beach	S. Mirick
10-21	645	Seabrook	Seabrook Beach	A. Delorey, D. Deifik
10-30	23	Greenland	Sunset Farm on Great Bay	S. Mirick
10-31	29	Stratham	Chapmans Landing	S. Mirick
11-02	750	Seabrook	Seabrook Beach	S. Mirick, J. Lawrence
11-09	1000	Seabrook	Seabrook Beach	S. Mirick
11-24	160	Hampton	Hampton Beach St. Pk.	R.& M. Suomala
Short	-hiller	l Dowitcher	L L	
08-01	18	Hampton	Henry's Pool, Rt. 101E by pumphouse	A.& B. Delorey
08-01	23	•		•
00-01	23	Rye	White & Seavey Is., Isles of Shoals	D. Hayward, K. Bixler, S. Elliot
08-23	13	Hampton	Hampton Harbor	M. Suomala
		Dowitcher	<u>r</u>	
11-03	1	Hampton	s. end of Meadow Pond	S. Mirick
Comn	non Si			
08-30	3	Salem	World End Pond	K. Folsom
09-28	1	Windham	Canobie Lake	M. Harvey
09-29	2	Exeter	wastewater treatment plant	A.& B. Delorey
10-10	1	Concord	Loudon Rd., behind PO	M. Suomala
10-10	1	Concord	Loudon Rd. fields behind PO	R.& M. Suomala, S. Mirick, J. Lawrence
10-17	1	Conway	Sherman Farm, E. Conway Rd.	R. Crowley
10-20	5	Durham	Rt. 155A fields	R.& M. Suomala
10-20	1	Lyme	Grant Brook	S. Sturup
11-01	1	Meredith	behind Meredith Shopping Center	T. Vazzano
11 01	1		contra increatin biopping conter	

#	town	location	observer(s)
1	Kensington	Rt. 107 residence	G. Gavutis, Jr.
can V	Voodcock		
		Elm Brook Park	M.Suomala
1	Concord	residence	R. Woodward
4	Jefferson	near Hazen Rd.& Rt. 115	G. Gavutis, Jr.
ecked	Phalarope		
2	•	offshore	T. Vazzano, et al.
18		Jeffreys Ledge	S. Sturup
halar	оре		
100	Seabrook	Cashes Ledge & vicinity	S. Mirick, D. Abbott, R. Heil, et al.
rope	-		
7	Rye	whalewatch to Jeffreys Ledge	R.& M. Suomala, J. Smith, S. Lerman
1	Rye	between Rye Harbor & Star Is.	M. Suomala, R. Woodward, et al.
rine J	aeger		
	-	Cashes Ledge & vicinity	S. Mirick, D. Abbott, R. Heil, et al.
2		on return from Jeffreys Ledge	J. Smith, S. Lerman, R.& M. Suomala
1	Rye	Pulpit Rocks	S. Mirick, et al.
itic Ja	leaer		
	-	Ragged Neck	S. Mirick, J. Lawrence
	•	Pulpit Rocks	S. Mirick, et al.
1	Rye	off Ragged Neck	A. Delorey
r sp.			
1	Rye	off Pulpit Rocks	R.& M. Suomala
ina G	Juli		
		White & Seavey Is Isles of Shoals	D. Hayward, K. Bixler,
-	2	,,	S. Elliot
25		NH coast	S. Mirick
17	Seabrook	Seabrook Beach	S. Mirick
30	Rye	NH coast	R.& M. Suomala, J. Smith,
1	Rye	Pulpit Rocks	S. Lerman R.& M. Suomala
	5	L.	
	Portsmouth	near Portsmouth Fish Pier	S. Mirick, J. Lawrence
			R.& M. Suomala
1	Rye	Odiorne Pt. St. Pk.	S. Mirick, Seacoast Chapter FT
arte'	s Gull		
1	Pittsburg	First Connecticut Lake	E. Nielsen
	Hampton	Bicentennial Park	M. Suomala
70	manipton	Dicentennari ark	Ivi. Suomana
	can V 1 1 4 eckec 2 18 halar 100 rope 7 1 rine J 4 2 1 itic Ja 2 1 itic Ja 2 1 itic Ja 3 0 1 itic Ja 3 1 1 1 1 1 1 1 1 1 1 1 1 1	can Woodcock 1 Hopkinton 1 Concord 4 Jefferson ecked Phalarope 2 18 halarope 100 Seabrook rope sp. 7 Rye 1 Rye 1 Rye rine Jaeger 4 Seabrook 2 1 Rye itic Jaeger 2 Rye 2 Rye 1 Rye itic Jaeger 2 Rye 1 Rye itic Jaeger 2 Rye 1 Rye 25 17 Seabrook 30 Rye 1 Rye 1 Rye 25 17 Seabrook 30 Rye 1 Rye 5 5 5 7 5 5 5 5 5 5 5 5 5 5 5 5 5	can Woodcock 1 Hopkinton Elm Brook Park 1 Concord residence 4 Jefferson near Hazen Rd.& Rt. 115 ecked Phalarope 0 Seabrook Cashes Ledge & vicinity rope sp. 7 Rye whalewatch to Jeffreys Ledge 1 Rye between Rye Harbor & Star Is. rine Jaceger 4 Seabrook Cashes Ledge & vicinity 2 on return from Jeffreys Ledge 1 Rye Pulpit Rocks rine Jaceger 2 on return from Jeffreys Ledge 1 Rye Pulpit Rocks itic Jaceger 2 on return from Jeffreys Ledge 1 Rye Pulpit Rocks itic Jaceger 2 sagged Neck 2 Rye Pulpit Rocks 1 Rye off Pulpit Rocks ing Gull 3 Rye 3 Rye White & Seavey Is., Isles of Shoals 25 NH coast 1 17 Seabrook Seabrook Beach 30 Rye Pulpit Rocks<

date	#	town	location	observer(s)
Bona	parte'	s Gull—continue	d	
09-21		Portsmouth	Portsmouth Harbor	S. Mirick, J. Lawrence
10-17	150	Seabrook	marina	A.& B. Delorey
10-17	25	Newmarket	Great Bay, Bay View Dr.	S. Mirick
10-30	75	Greenland	Sunset Farm on Great Bay	S. Mirick
11-17	40	Rye	Ragged Neck	D. Donsker, M. Resch
Ring-l	billed	Gull		
11-29	500	Windham	Cobbetts Pond	M. Harvey
Icelan	d Gul	I		
11-10	1	Seabrook	Seabrook Beach	S. Mirick
11-11	4	Rochester	Pickering Ponds trails	S. Mirick
11-15	1	Rochester	wastewater treatment plant	S. Mirick
11-17	1	Rye	Ragged Neck	D. Donsker, M. Resch
Lessei	r Blac	k-backed Gull		
09-09	1	Seabrook	Cashes Ledge	S. Mirick, R. Heil, et al.
11-01	1	Rochester	wastewater treatment plant	S. Mirick
11-03	1	Rye	Odiorne Pt. St. Pk.	R. Quinn, G. Robbins,
05	1		Colorine I ti Sti I K.	Capital Area Chapter FT
11-07	1	Durham	Durham Landing	S. Mirick
11-10	1	Rye	Odiorne Pt. St. Pk.	S. Mirick, BBC FT
11-11	2		wastewater treatment plant	S. Mirick
11-15	1	Rochester	wastewater treatment plant	S. Mirick, O. Spaulding
11-15	1	Durham	Durham Landing	S. Mirick
			Dumain Landing	S. WIITER
		ed Kittiwake		
09-22	1	Rye	whalewatch, inside Isles of Shoals	R. M. Suomala, J. Smith,
00.04	1	D		S. Lerman
09-24	1	Rye	Rye Harbor St. Pk.	M. Suomala
Gull s	р.			
10-29	4000	Rochester	Rochester area	S. Mirick
Caspi	an Tei	rn		
09-13	1	Seabrook	Seabrook Beach	S. Mirick
09-22	2	Rye	Rye Harbor St. Pk.	R.& M. Suomala, J. Smith,
		-	-	S. Lerman
Rosea	ite Ter	'n		
08-01	113	Rye	White & Seavey Is., Isles of Shoals	D. Hayward, K. Bixler, S. Elliot
08-28	20	Rye	White & Seavey Is., Isles of Shoals	S. Elliot D. Hayward, J. Kelly
Comn	non Te	ern		
08-02	5500	Rye	White & Seavey Is., Isles of Shoals	D. Hayward, K. Bixler, S. Elliot
08-29	600	Rye	White & Seavey Is., Isles of Shoals	D. Hayward, J. Kelly
08-30	200	Rye	Rye Ledge	R.& M. Suomala
09-16	200	Newmarket	Great Bay, Bay View Dr.	S. Mirick
09-22	$\frac{2}{2}$	Rye	Jeffreys Ledge	R.& M. Suomala, J. Smith,
07-22	4	itye	Juneys Leage	S. Lerman
10-07	2		to & from Jeffreys Ledge	J. Berry, D. Green, S. Mirick
11-02	1	Hampton	Bicentennial Park	S. Mirick, J. Lawrence
11-02	1	rampion	Diventeninai i alk	5. MILLER, J. LAWICHEE

date	#	town	location	observer(s)
Arctic 1	ſern			
08-03	4	Rye	White & Seavey Is., Isles of Shoals	D. Hayward, K. Bixler, S. Elliot
08-25	1	Rye	White & Seavey Is., Isles of Shoals	D. Hayward, M. Tarr
Forster	's Te	rn		
10-17	1	Seabrook	marina	A.& B. Delorey
Black 1	ern			
08-12	1	Rye	Seavey Island	S. Mirick, R.& M. Suomala

Alcids through Raven

The only alcids reported for the fall were Razorbills, with a very high count of 84 seen from shore on November 23. Four reports of Yellow-billed Cuckoo were more than normal for the fall; however, a late bird did not make it and was found dead on November 9 in New Boston. Forty Ruby-throated Hummingbirds in Chatham on August 18 must have been a truly incredible site! A nest of Red-bellied Woodpeckers in Windham produced two young for one of the only documented nesting records for this species (see the Summer 2002 issue of *New Hampshire Bird Records* and the upcoming issue).

An interesting report was received of Monk Parakeets from Pelham, where as many as three individuals were present during August and apparently at least a pair had been present since the beginning of April! Monk Parakeets are a popular cage bird; however, they have also established a few small colonies in southern Massachusetts and northern Rhode Island. Presumably, these individuals represent escaped birds from captivity.

date	#	town	location	observer(s)
Razor	bill			
11-23	77	Rye	Ragged Neck	A.& B. Delorey, BBC FT
11-23	7	Rye	Rye Ledge	A.& B. Delorey, BBC FT
Mour	ning [Dove		
10-07	300	Concord	Loudon Rd., behind PO	M. Suomala
10-12	315	Concord	Loudon Rd. fields behind PO	R.& M. Suomala, S. Mirick, J. Lawrence
Monk	Para	keet		
August	3	Pelham	residence	J. Szafran
Black	billed	d Cuckoo		
08-08	1	Pittsburg	Scott Bog	J. Stockwell
08-20	1	Pittsburg	Magalloway Rd.	E. Nielsen
Yellov	v-bille	ed Cuckoo		
09-06	1	Windham	Castle Hill Rd.	M. Harvey
09-29	1	Holderness	fields & wetlands s. of Rt. 175A	J. Williams
09-29	1	Rye	Star Island	M. Suomala, R. Woodward, et al.
11-09	1	New Boston		B. Linscott

	#	town	location	observer(s)
Easter	n Scr	eech-Owl		
09-10	1	Gilsum	Hammond Hollow	M. Wright
Short-	eared	l Owl		
10-20	1	Rye	Rye Harbor St. Pk.	R.& M. Suomala
11-16	1	Hampton	Hampton Beach St. Pk.	S. Mirick, J. Lawrence
		1	F	
NOrth 08-10		aw-whet Owl Exeter	residence	G. Prazar
	-		residence	O. Flazal
		ighthawk		
08-02	1	Keene	Winchester & Wilson Sts.	M. Wright
08-11	1	Tilton	downtown	P. Hunt
08-21	3	Hanover	Smith Rd.	S. Sturup
08-23	100	Boscawen		C. Swartz
08-25	8	Durham	Rt. 108 near Bennet & Longmarsh Rds.	G. Gavutis, Jr.
08-26	9	Kensington	South Rd. residence	G. Gavutis, Jr.
08-26	25	Rollinsford	Sligo Road	S. Mirick, M. Gowdy
09-06	6	Newmarket	Great Bay, Bay View Dr.	S. Mirick
09-11	2	Rye	Rye Ledge	S. Mirick
09-13	1	Seabrook	Seabrook Beach	S. Mirick
Chimn	ey Sv	wift		
08-11	26	Northfield	Northfield census route	P. Hunt
09-09	23	Windham	Castle Hill Rd.	M. Harvey
Ruby-	throa	ted Humming	bird	-
08-18	40	Chatham	Sperling's residence	R. Crowley
08-18	10	Chatham	residence	R. Crowley
09-26	10	Concord	Jennifer Dr.	J. Stockwell
09-30	1	Chichester	Smith Sanborn Rd.	R.& M. Suomala
	-			
fall	emea 4	Woodpecker Windham	Costle Hill Pd	M Harriov
	-		Castle Hill Rd.	M. Harvey
09-21	2	Windham	Mitchell Pond	M. Harvey, B. Griffith
09-21	1	Hollis	Beaver Brook Assoc., Maple Farm	A.& B. Delorey, D. Deifik, BBC FT
09-25	1	Newmarket	Great Bay, Bay View Dr.	S. Mirick
10-07	1	Windham	Cobbetts Pond	M. Harvey
10-19	1	Rye	Furhill Ave.	J. Raynes
10-27	1	E. Kingston	South Rd.	D. Finch
11-09	1	Stratham	Sandy Pt.	B.& A. Delorey
11-17	1	Exeter	residence	G. Prazar
11-17	1	Windham	residence	K. Freeman
11-17	1	Newmarket	Bay Rd.	H. Chary
11-28	1	Stratham	Sandy Pt. boat launch	M. Harvey, B. Griffith
			-	
		ied Sapsucker		
08-22	4	Campton	Campton Bay outlet at dam	B. Taffe
09-29	2	Gilsum	Hammond Hollow	M. Wright
09-29	3	Rye	Star Island	M. Suomala, R. Woodward, et al.
	5	Holderness	wetlands s. of Rt. 175A	J. Williams
10-06				
10-06		Concord	Loudon Rd fields behind PO	R X M Niomaia Arai
10-06	2	Concord Northfield	Loudon Rd. fields behind PO Northfield census route	R.& M. Suomala, et al.
		Concord Northfield Hopkinton	Loudon Rd. fields behind PO Northfield census route Elm Brook Pk.	R.& M. Suomaia, et al. P. Hunt R. Woodward

date	#	town	location	observer(s)
10-14	2	Rye	Odiorne Pt. St. Pk.	S. Mirick, J. Lawrence
11-19	1	Campton	residence	S. Mirick
Black	hack	ed Woodpecker		
08-04	раск 2	Jefferson	Little Charry Dond	D. Covetski
08-04	1	Beans Grant	Little Cherry Pond	D. Govatski D. Govatski
08-24 09-07	1	T&M Purchase	near Mizpah Hut Caps Ridge trail, Pothole Rock	D. Govatski
11-30	2	Beans Grant	Crawford Path, jct. Mizpah Cut-off trail	D. Govatski
	_		Crawford I ani, jet. Ivitzpan Cut-on tran	D. Govatski
Northe				
09-17	7	Deerfield	Mountain Rd. Ext.	C. & J. Carr
09-29	6	Rye	Star Island	M. Suomala, R. Woodward, et al.
10-01	5	Gilmanton	Middle Route	B. Sens
10-04	27	Holderness	US Forest Service office	J. Williams
10-06	5	Holderness	wetlands s. of Rt. 175A	J. Williams
10-06	18	Lyme	Grant Brook	S. Sturup
10-07	10	Concord	Loudon Rd., behind PO	M. Suomala
11-14	1	Nashua	Clovercrest Dr.	B. Harris
11-16	1	Concord	Loudon Rd. fields behind PO	M. Suomala
Olive-s	sided	l Flycatcher		
08-19	1	Windham	Mitchell Pond	M. Harvey
08-25	1	Sandwich	Thompson WS	T. Vazzano, P.& G. Hoag
Easteri	n Wo	od-Pewee		
08-23	3	Lyman	Dodge Pond	S.& M. Turner
08-27	10	Windham	Castle Hill Rd.	M. Harvey
08-31	4	Concord	Turkey Pond survey	R. Woodward
09-20	1	Kensington	South Rd., Rt. 107 residence	G. Gavutis,Jr.
09-21	1	Concord	Concord Airport	R.& M. Suomala
09-21	1	Northfield	Northfield census route	P. Hunt
Yellow	-bell	ied Flycatcher		
08-19	1	Pittsburg	Cozzie Brook Rd.	E. Nielsen
08-27	3	Sandwich	Thompson WS	T. Vazzano, J. Skelton
09-18	1	Lebanon	Boston Lot Lake	S. Sturup
09-21	1	Windham	Castle Hill Rd.	M. Harvey
Alder I	Flyce	tcher		
08-10	-	Canterbury	sod farm	R. Quinn, Capital Area
00 10	-	- uniter our y		Chapter FT
08-18	3	Northfield	Northfield census route	P. Hunt
\ A/ill	, Eh.,	catcher		
	-	Canterbury	sod farm	R Quinn Canital Area
08-10	5	Canterbury	sou faith	R. Quinn, Capital Area Chapter FT
Empide				
09-14	6	Windham	Castle Hill Rd.	M. Harvey
Easteri	n Pho	oebe		
09-21	5	Concord	Concord Airport	R.& M. Suomala
09-21	6	Canterbury	sod farms	R.& M. Suomala
09-22	8	Lyme	Post Pond	S. Sturup
10-24	1	Kensington	Rt.107 residence, South Rd.	G. Gavutis
10-30	1	Newmarket	Bay Rd.	H. Chary
				-

date	#	town	location	observer(s)
Easter	n Kin	gbird		
08-04	4		Magalloway R.& n. end of L. Umbagog	M. Turner, et al.
08-04	10	Northfield	Northfield census route	P. Hunt
08-17	12	Concord	Turkey Pond survey	R. Woodward
08-18	3	Wolfeboro	behind Bailey's Restaurant & motel	G. Prazar
09-05	2	Rye	Star Island	T. Chase
North	ern S	hrike		
10-28	1	Dover	Bellamy R. WMA	M. Suomala
10-30	1	New London	Pingree Rd.	A.& R. Vernon
11-19	1	Chester	Hillside Haven	A.& B. Delorey, B. Goodwin
11-26	1	Sandwich	Rt. 113 at Bunker Hill Rd.	T. Vazzano
Yellow	/-thro	ated Vireo		
08-16	1	Kensington	South Rd. residence	G. Gavutis, Jr.
09-07	2	Windham	Mitchell Pond	M. Harvey
Blue-h	eade	d Vireo		
09-14		Dixville	Rt. 26 wildlife viewing area	K. Babbit
09-29	2	Rye	Star Island	M. Suomala, R. Woodward, et al.
09-29	3	Lyme	Grant Brook	S. Sturup
10-06	4	Northfield	Northfield census route	P. Hunt
10-07	2	Hanover	Dartmouth College campus	S. Sturup
11-10	1	Northfield	Northfield census route	P. Hunt
Warbl	ing V	íreo		
09-21	1	Northfield	Northfield census route	P. Hunt
Philad	elphi	a Vireo		
08-19	1	Pittsburg	Big Brook Bog Rd.	E. Nielsen
09-05	1	Windham	Castle Hill Rd.	M. Harvey
09-14	1	Windham	Castle Hill Rd.	M. Harvey
09-18	1	Sandwich	Guinea Pond Trail	T. Vazzano, B. Bruni
09-29	1	Lyme	Grant Brook	S. Sturup
10-13	1	Lebanon	Boston Lot Lake	S. Sturup
Red-ey	yed V	'ireo		
08-17	8	Concord	Turkey Pond survey	R. Woodward
08-30	6	Sandwich	Diamond Ledge Rd.	T. Vazzano
09-23	18	Windham	Castle Hill Rd.	M. Harvey
09-29	3	Rye	Star Island	M. Suomala, R. Woodward,
10-05	1	Durham	Foss Farm	et al. R. Suomala
	1		Hatch Plaza	J. Williams
10-05 10-06	1	Plymouth Northfield	Northfield census route	P. Hunt
10-00	1	Concord	Loudon Rd., behind PO	M. Suomala
		Concord	Loudon Rd., bennid i O	Wi. Suomana
Gray.	-	Dittabuer	East Inlat Dd	E Mielson
08-21	6	Pittsburg Boons Grant	East Inlet Rd.	E. Nielsen
08-24 09-28	2 2	Beans Grant Jefferson	Mount Pierce summit	D. Govatski D. Govatski, Ammonoosuc
			Little Cherry Pond	Chapter FT
09-29	2	Beans Grant	Mt. Jackson summit	D. Govatski, C. Bretton
10-02	4	Beans Grant	Mizpah Spring area	M. Suomala, J. Smith
10-14	2	T&M Purchase	Caps Ridge Trail	M.& J.& D. Harvey
11-30	7	Beans Grant	Crawford Path	D. Govatski

date	#	town	location	observer(s)
Fish Cr	ow			
08-26	9	Concord	Pleasant St.	R. Quinn
09-13	1	Concord	South Rd.	R. Woodward
09-14	7	Windham	Canobie Lake	M. Harvey
Commo	on R	aven		
08-17	2	Gilsum	Hammond Hollow	M. Wright
11-24	1	Kensington	Muddy Pond area	G. Gavutis, Jr.
11-30	1	E. Kingston	Hog Hill	G. Gavutis, Jr.
		Ũ	C C	

Horned Lark through Warblers

No large concentrations of swallows were noted for the fall; however, a report of an "entirely white" Tree Swallow was noteworthy from Kensington on August 17. Remarkably, only three Red-breasted Nuthatches were reported, highlighting the poor fall for this sometimes "invasive" species. Carolina Wrens have rebounded in numbers over the last few years and were reported from many areas in the southern part of the state, with a few birds as far north as the Lakes Region and up the Connecticut River into Hanover.

Warbler migration was noteworthy from a few locations for the fall. Blueberry Hill in Hanover saw good numbers of warblers on September 20, with a flock 200 birds believed to be mostly Yellow-rumped Warblers, while flocks in Windham amounted to over 120 warblers on September 23, most of which were believed to be Blackpoll Warblers.

Yellow-breasted Chats and **Connecticut Warblers** were reported in above-average numbers for the fall season. The only late warblers reported were a female Blackthroated Blue Warbler along the coast and a Nashville Warbler in Northfield, both seen on October 27, and a Northern Parula in Rye on November 3.

date	#	town	location	observer(s)
Horne	d Lar	k		
08-03	9	Errol	Lake Umbagog	R. Quinn, et al.
10-17	8	Sandwich	Whiteface Intervale	T. Vazzano, G. Dennis
11-16	2	Concord	Loudon Rd. fields behind PO	R.& M. Suomala
11-17	30	Rye	Ragged Neck	D. Donsker, M. Resch
Purple	Mar	tin		
08-30	1	Rye	Concord Pt.	R.& M. Suomala
Tree Sv	wallo	w		
08-17	1	Kensington	South Rd. residence	G. Gavutis, Jr.
09-22	80	Rye	Eel Pond & Ragged Neck	R.& M. Suomala, J. Smith S. Lerman
Northe	ern R	ough-winged S [,]	wallow	
08-23	1	Rye	White & Seavey Is., Isles of Shoals	D. Hayward, M. Tarr
Bank S	Swal	low		
08-04	3	Gilsum	Hammond Hollow	M. Wright
08-30	2	Rye	Concord Pt.	R.& M. Suomala
09-15	1	Rye	Eel Pond	R.& M. Suomala

date	#	town	location	observer(s)
Cliff Sw	allo	w		
08-04	30	Gilsum	Hammond Hollow	M. Wright
Barn Sv	all			0
08-04	35	Gilsum	Hammond Hollow	M. Wright
08-04	27	Concord		R. Woodward
00-17	21	Concord	Turkey Pond survey	K. WOOUwalu
Boreal (Chic	kadee		
08-18	2	Pittsburg	Metallak Rd.	E. Nielsen
08-23	6	Pittsburg	East Inlet Rd.	E. Nielsen
08-23	8	Pittsburg	Perry Stream Rd.	E. Nielsen
08-24	5	Beans Grant	Mount Webster summit	D. Govatski
10-02	11	Beans Grant	Mizpah Spring area	M. Suomala, J. Smith
10-14	2	T&M Purchase	Cups Ridge Trail	M. Harvey
11-30	9	Beans Grant	Crawford Path	D. Govatski
Red-bre	act	ed Nuthatch		
08-23		Lyman	Dodge Pond	S.& M. Turner
		-	Dougerona	Side Int. Further
Brown C		-		N 11
09-05	14	Windham	Castle Hill Rd.	M. Harvey
09-29	3	Rye	Star Island	M. Suomala, R. Woodward,
				et al.
Carolina	w R	ren		
08-04	1	Northfield	Scribner St.	P. Hunt
08-10	1	Rye	White & Seavey Is., Isles of Shoals	E. Masterson, J. Kanter
08-18	1	Plymouth	Pine Gate Rd. residence	J.& R. Williams
08-19	1	Nashua	Waters Edge Dr.	J. Thompson
08-25	1	Warner	Rt.103 residence, 1 mi. e.of village	D.& L. Carroll
09-17	1	Kensington	South Rd. residence, Rt. 107	G. Gavutis, Jr.
09-20	1	Lebanon	Alice Peck Day Hospital	S. Sturup
09-29	1	Rye	Star Island	M. Suomala, R. Woodward,
0, 2,	•	Rje	bui island	et al.
09-30	2	Nashua	Clovercrest Dr.	B. Harris
10-07	1	Newmarket	Smith Garrison Rd.	S. Edwards
10 07	1	i të willar kët	residence near Lamprey R.	5. Edwards
10-14	1	Rye	Odiorne Pt. St. Pk.	S. Mirick, J. Lawrence
10-19	1	Hanover	Smith Rd.	S. Sturup
November		Hillsboro	Windsor Rd.	I. MacLeod
11-03	1	Portsmouth	McDonalds, Rt. 1	R. Woodward
11-03	1	Bedford	Liberty Hill	J. Foster
11-05	1	Sandwich	Squam Lake Rd.	P. Merriman, T. Vazzano
11-11	1		•	G.& S. Chase
		Hopkinton Nashua	Putney Hill Dublin Pd	
11-24	1	Nashua Stratham	Dublin Rd.	M. Hague
11-30 11-30	1 1	Stratham Salem	Sandy Pt. boat launch residence	M. Harvey, B. Griffith K. Folsom
			residence	K. 1'0150111
House V				- ···
08-09	4	Northfield	Northfield census route	P. Hunt
09-07	2	Ashland	Pemigewasset River by White Mtn. CC	
09-12	2	Durham	Foss Farm	R. Suomala
		C 1	D' 1 C/ '/ 1	R. Suomala
09-19 09-21	2	Concord Northfield	Birch St. community gardens Northfield census route	P. Hunt

date	#	town	location	observer(s)
Winter	Wre	en		
09-29	2	Rye	Star Island	M. Suomala, R. Woodward, et al.
09-29	2	Lyme	Grant Brook	S. Sturup
11-09	3	Windham	Mitchell Pond	M. Harvey
Marsh	Wre	n		
08-04	1	Errol	Sweet Meadow marsh	P. Theriault, K. Olson
09-29	6	Stratham	Squamscott R. marshes	S. Mirick, J. Berry, D. Finch, et al.
Golder	1-cro	wned Kinglet		
08-20	34	Pittsburg	East Inlet Rd.	E. Nielsen
08-22	24	Pittsburg	Big Brook Bog Rd.	E. Nielsen
08-23	24	Pittsburg	Perry Stream Rd.	E. Nielsen
11-10	6	Northfield	Northfield census route	P. Hunt
11-29	15	Kensington	w. end of Moulton Ridge	G. Gavutis, Jr.
		ned Kinglet	č	
08-23	1	Lyman	Dodge Pond	S.& M. Turner
09-18	4	Sandwich	Guinea Pond Trail	T. Vazzano, B. Bruni
09-21	1	Northfield	Northfield census route	P. Hunt
10-04	12	Holderness	US Forest Service office	J. Williams
10-04	15	Northfield	Northfield census route	P. Hunt
10-28	4	Dover	Bellamy R. WMA	M. Suomala
11-09	2	Windham	Mitchell Pond	M. Harvey
11-07	1	Pittsfield	Concord Hill	B. Droledt
11-17	1	Holderness	US Forest Service lot	J. Williams, J. Turley
	-			or (())
08-01	4 ray	Gnatcatcher Windham	Mitchell Pond	M. Harvey
08-10	1	Lebanon	mouth of Mascoma R.	P. Hunt
08-10	1	Canterbury	sod farm	R. Quinn, Capital Area Chapter FT
08-28	1	Sandwich	Diamond Ledge Rd.	T. Vazzano
Easteri	n Blu	ebird		
09-03	28	Windham	Castle Hill Rd.	M. Harvey
09-21	15	Plymouth	fairgrounds	J. Williams
10-02	19	Jefferson	Valley Rd.	J. Berry, R. Quinn, et al.
10-04	12	Gilmanton	Loon Pond Rd.	J. Stockwell
10-13	10	Plymouth	Fairgrounds Rd.	J. Williams
10-23	22	Francestown	Red House Rd.	B. Hanlon
10-27	50	Windham	Castle Hill Rd.	M. Harvey
11-04	16	Chester	Hillside Haven	A.& B. Delorey
11-09	35	Windham	Mitchell Pond	M. Harvey
11-15	20	Kensington	South Rd. residence, Rt. 107	G. Gavutis, Jr.
Swain	son's	Thrush		
09-18	1	Sandwich	Guinea Pond Trail	T. Vazzano, B. Bruni
10-26	1	Plainfield	Croydon Tpk., E. Plainfield	P. Stettenheim
10-20				
Hermit	Thru	Jsh		
Hermit	Thru 9	Jsh Sandwich	Guinea Pond Trail	T. Vazzano, B. Bruni
			Guinea Pond Trail Diamond Ledge Rd.	T. Vazzano, B. Bruni T. Vazzano

date	#	town	location	observer(s)
Herm	it Thru	ush—continued		
10-15	7	Benton	North-South Rd., WMNF	J. Williams
10-20	10	Northfield	Northfield census route	P. Hunt
10-26	6	New London	Pingree Rd.	A.& R. Vernon
10-27	5	Concord	Turkey Pond	R. Woodward
11-17	1	Concord	Beaver Meadows Village	P. Niswander
11-28	1	Concord	Beaver Meadows Village	P. Niswander
Wood	l Thru	sh		
08-11	2	Kensington	South Rd. residence	G. Gavutis, Jr.
08-20	1	Columbia	residence	D. Killam
09-03	1	Chichester	Smith Sanborn Rd.	R. & M. Suomala
09-15	1	Kensington	South Rd. residence, Rt. 107	G. Gavutis, Jr.
10-01	1	Whitefield	Mountain View Rd.	J. Berry
10-03	1	Northfield	Northfield census route	P. Hunt
Amer	ican R	lobin		
08-09	41	Northfield	Northfield census route	P. Hunt
08-26	50	Jefferson	Pondicherry WS	S. & M. Turner
10-02	40	Deerfield	Mountain Rd. Ext.	C.& J. Carr
10-04	40	Holderness	US Forest Service office	J. Williams
10-17	100	Kensington	Rt. 107 residence, South Rd.	G. Gavutis
10-28	30	Dover	Bellamy R. WMA	M. Suomala
10-29	56	Northfield	Northfield census route	P. Hunt
11-09	200	Kensington	South Rd residence, Rt. 107	G. Gavutis, Jr.
11-16	50	Kensington	South Rd residence, Rt. 107	G. Gavutis, Jr.
Gray	Catbi	rd		
08-05	6	Kensington	South Rd. residence	G. Gavutis, Jr.
08-11	15	Northfield	Northfield census route	P. Hunt
09-12	6	Durham	Foss Farm	R. Suomala
09-22	6	Lyme	Post Pond	S. Sturup
09-29	5	Lyme	Grant Brook	S. Sturup
09-29	10	Rye	Star Island	M. Suomala, R. Woodward, et al.
10-06	6	Concord	Loudon Rd. fields behind PO	R.& M. Suomala, et al.
10-06	2	Holderness	wetlands s. of Rt. 175A	J. Williams
10-28	1	Chester	Hillside Haven	A. Delorey
10-30	1	Nashua	Clovercrest Dr. residence	B. Harris
Brow	n Thro	asher		
08-10	1	Canterbury	sod farm	R. Quinn, Capital Area Chapter FT
08-31	2	Plymouth	Pine Gate Rd.	J.& R. Williams
09-07	1	Plymouth	Pine Gate Rd.	J. Williams
09-14	1	Windham	Castle Hill Rd.	M. Harvey
09-21	1	Canterbury	sod farms	R.& M. Suomala
10-06	1	Hopkinton	Elm Brook Pk.	R. Woodward
Europ	ean S	tarling		
		Portsmouth	Great Bog blackbird roost	S. Mirick
Amer	ican P	Pipit		
09-13	1	Rye	off Rt. 1A	S. Mirick
09-24	6	Concord	Locke Rd. sod farms	R.& M. Suomala
	-			

10-04 60 Concord Silk Farm WS fields R. Suomala, P. Hunt 10-12 50 Sandwich Whiteside Intervale T. Vazzano, R. Ridgely 10-17 50 Durham Rt. 155A fields R. & M. Suomala 10-20 55 Concord Tirkey Pond R. Woodward 10-22 80 Concord Silk Farm WS R. Quinn 11-11 14 Concord Loudon Rd. fields behind PO R. & M. Suomala 10-03 150 Plymouth Hatch Plaza J. Williams 11-16 110 Chester Hatch Plaza J. Williams 11-24 207 Northfield P. Hunt 11-30 85 Holdemess Plymouth State College field house J. Williams Blew-winged Warbler 0.00 ver Bellamy R. WMA M. Suomala Northfield 0.55 Farm R. Suomala 0.00 ver Bellamy R. WIA M. Harvey 0.21 I Durham Forss Farm R. Suomala 0.21 Sandwich Guinea Pond Trail	date	#	town	location	observer(s)
10-17 50 Durham Moore fields, Rt. 155A S. Mirick S. Mirick 10-20 55 Concord Turkey Pond R. Woodward 10-20 55 Concord Silk Farm WS R. Quinn 11-11 14 Concord Silk Farm WS R. Quinn 11-11 14 Concord Loudon Rd. fields behind PO R. & M. Suomala Cedar Waxwing Deer Mountain Rd. E. Nielsen J. Williams 10-03 150 Plymouth Hatch Plaza J. Williams 11-16 10 Chester Hillslide Haven A. & B. Delorey 11-24 207 Northfield P. Hunt P. Hunt 11-30 85 Holdemess Plymouth State College field house J. Williams Bue-winged Warbler Dever Bellamy R. WMA M. Suomala Cancord Lowker B. Farm R. Suomala M. Harvey 09-07 3 Windham Castle Hill Rd. M. Harvey 09-12 1 Durham Foss Farm R. Suomala 09-13 Windham Castle H	10-04	60	Concord	Silk Farm WS fields	R. Suomala, P. Hunt
10-20100DurhamRt. 155A fieldsR.& M. Suomala10-2055ConcordTurkey PondR. Woodward10-2280ConcordSilk Farm WSR. Quinn11-1114ConcordLoudon Rd. fields behind POR.& M. SuomalaConcordLoudon Rd. fields behind POR.& M. SuomalaConcordLoucke Rd. near sod farmR. M. Suomala11-1175ConcordLocke Rd. near sod farmR. & M. Suomala11-24207NorthfieldP. Hunt11-24207NorthfieldPlymouth State College field houseJ. WilliamsBleu=winged Warbler11-24207NorthfieldN. Suomala10-201SandwichGuinea Pond TrailT. Vazzano, et al.09-031HoldernessUS Forest Service lotJ. Williams09-031HoldernessUS Forest Service lotJ. Williams09-121DurhamFoss FarmR. Suomala09-121NorthfieldNorthfield census routeP. HuntOrcange colspan="2">Castle Hill Rd.M. Harvey09-143WindhamCastle Hill Rd.M. Harvey09-121NorthfieldNorthfield census routeP. HuntOrcange colspan="2">Northfield01Castle Hil	10-12	50	Sandwich	Whiteside Intervale	T. Vazzano, R. Ridgely
10-2055ConcordTurkey PondR. Woodward $10-22$ 80ConcordSilk Farm WSR. Quinn $11-11$ 14ConcordLoudon Rd. fields behind POR.& M. SuomalaCeder Waxwing $08-22$ 32PittsburgDeer Mountain Rd.E. Nielsen $10-03$ 150PlymouthHatch PlazaJ. Williams $11-11$ 75ConcordLocke Rd. near sod farmR.& M. Suomala $11-14$ 100ChesterHillside HavenA.& B. Delorey $11-24$ 207NorthfieldP. HuntP. Hunt $11-30$ 85HoldernessPlymouth State College field houseJ. WilliamsBlewwinged Warbler08-201SandwichGuinea Pond TrailT. Vazzano, et al.09-073WindhamMichell PondM. Harvey09-073WindhamMichell PondM. Harvey09-121DurhamFoss FarmR. SuomalaOrenge-crowned Warbler09-211NorthfieldNorthfield census routeP. HuntOrenge-crowned Warbler09-211ChesterDerry Rd.A. & B. Delorey09-211NorthfieldNorthfield census routeP. HuntOrenge-crowned Warbler09-121ChesterDerry Rd.A. & B. Delorey09-211Northf	10-17	50	Durham	Moore fields, Rt. 155A	S. Mirick
10-22 80 Concord Silk Farm WS R. Quinn 11-11 14 Concord Loudon Rd. fields behind PO R. & M. Suomala Cedar Waxwing 0 Beer Mountain Rd. E. Nielsen 1 10-03 150 Plymouth Hatch Plaza J. Williams 11-16 110 Chester Hillside Haven A. & B. Delorey 11-24 207 Northfield P. Hunt J. Williams 11-30 85 Holderness Plymouth State College field house J. Williams Blue-winged Warbler 0 Standwich G. Prazar P. Hunt 11-30 85 Holderness US Forest Service lot J. Williams 09-03 1 Holderness US Forest Service lot J. Williams 09-07 3 Windham Caste Hill Rd. M. Harvey 09-12 1 Durham Forest Service lot J. Williams 09-03 1 Northfield P. Hunt Harvey 09-12 1 Durham Caste Hill Rd. M. Harvey 09-21 1	10-20	100	Durham		R.& M. Suomala
11-1114ConcordLoudon Rd. fields behind POR.& M. SuomalaCeckar Waxwing08-2232PittsburgDeer Mountain Rd.E. NielsenJ. Williams11-04150PlymouthHatch PlazaJ. Williams11-16110ChesterLocke Rd. near sod farmR.& M. Suomala11-1475ConcordLocke Rd. near sod farmR.& M. Suomala11-1240ConcordLocke Rd. near sod farmR.& M. Suomala11-24207NorthfieldPlymouth State College field houseJ. WilliamsBlue-winged WarblerBlue-winged Warbler08-311DoverBellamy R. WMAM. SuomalaTennesset Warbler08-201SandwichGuinea Pond TrailT. Vazzano, et al.09-031HoldernessUS Forest Service lotJ. Williams09-012SumhamMitchell PondM. Harvey09-143WindhamCastle Hill Rd.M. Harvey09-211NorthfieldNorthfield census routeP. Hunt10-201ChesterDeerry Rd.A. & B. Delorey02-201WindhamCastle Hill Rd.M. Harvey09-145Sindmid Ledge Rd.T. Vazzano09-145SandwichD	10-20		Concord	Turkey Pond	R. Woodward
Ceder Waxwing08-2232PittsburgDeer Mountain Rd.E. Nielsen10-03150PlymouthHatch PlazaJ. Williams11-1175ConcordLocke Rd. near sod farmR.& M. Suomala11-11110ChesterHillside HavenA.& B. Delorey11-2040ExeterExeter Hospital parking lotG. Prazar11-3085HoldemessPlymouth State College field houseJ. WilliamsBule-winged Warbler08-311DoverBellamy R. WMAM. SuomalaTennessee Warbler08-201SandwichGuinea Pond TrailT. Vazzano, et al.09-031HoldernessUS Forest Service lotJ. Williams09-073WindhamMitchell PondM. Harvey09-121DurhamFoss FarmR. Suomala09-143WindhamCastle Hill Rd.M. Harvey09-111NorthfieldNorthfield census routeP. HuntOrange-crowmed Warbler10-201WindhamCastle Hill Rd.M. Harvey09-145SandwichDiamond Ledge Rd.T. Vazzano09-145SandwichDiamond Ledge Rd.T. Vazzano09-145WindhamCastle Hill Rd.M. Harvey09-152SandwichDiamond Ledge Rd.T. Vazzano09-145WindhamCastle Hill Rd.M. Harvey09-15 <td< td=""><td>10-22</td><td>80</td><td>Concord</td><td>Silk Farm WS</td><td>R. Quinn</td></td<>	10-22	80	Concord	Silk Farm WS	R. Quinn
08-22 32 Pittsburg Deer Mountain Rd. E. Nielsen 10-03 150 Plymouth Hatch Plaza J. Williams 11-11 75 Concord Locke Rd. near sod farm R.& M. Suomala 11-16 110 Chester Hillside Haven A.& B. Delorey 11-24 207 Northfield P. Hunt P. Hunt 11-30 85 Holdemess Plymouth State College field house J. Williams Bellamy R. WMA M. Suomala Temessee Warbler 08-31 1 Dover Bellamy R. WMA M. Suomala Temessee Warbler 08-03 1 Holdemess US Forest Service lot J. Williams 09-07 3 Windham Mitchell Pond M. Harvey 09-12 1 Durham Foss Farm R. Suomala 09-21 1 Northfield Northfield census route P. Hunt 10-06 1 Northfield Northfield census route P. Hunt 10-20 1 Chester Derry Rd. A. & B. Delorey	11-11	14	Concord	Loudon Rd. fields behind PO	R.& M. Suomala
10-03 150 Plymouth Plymouth Locke Rd, near sod farm Locke Rd, near sod farm R& M. Suomala $11-16$ 110 Checker Cocke Rd, near sod farm Hilside HavenA. & B. Delorey $11-20$ 40 ExeterExeter Hospital parking lot Plymouth State College field houseG. Prazar Plymouth State College field house $11-24$ 207 NorthfieldPlymouth State College field houseJ. WilliamsBlue-winged WarblerWarblerJ. WilliamsBlue-winged Plymouth State College field houseJ. Williams $810e-xingedWarblerBellamy R. WMAM. SuomalaM. Suomala7000000000000000000000000000000000000$	Cedar	Wax	wing		
11-1175ConcordLocke Rd. near sod farmR.& M. Suomala11-16110ChesterHillside HavenA.& B. Delorey11-24207NorthfieldDetecterP. Hunt11-3085HoldemessPlymouth State College field houseJ. WilliamsBlue-winged Warbler08-311DoverBellamy R. WMAM. SuomalaTennesseeWarbler08-201SandwichGuinea Pond TrailT. Vazzano, et al.09-031HoldemessUS Forest Service lotJ. Williams09-073WindhamMitchell PondM. Harveg09-121DurhamFoss FarmR. Suomala09-143WindhamCastle Hill Rd.M. Harveg09-211NorthfieldNorthfield census routeP. Hunt10-201ChesterDerry Rd.A. & B. Delorey10-201ChesterCastle Hill Rd.M. Harveg09-111ChesterDerry Rd.A. & B. Delorey10-201ChesterDerry Rd.A. & B. Delorey10-201ChesterDerry Rd.A. & B. Delorey10-201ChesterDerry Rd.A. & B. Delorey09-11SSudwichDiamond Ledge Rd.T. Vazzano09-12S andwic	08-22	32	Pittsburg	Deer Mountain Rd.	E. Nielsen
11-16 110 Chester Hillside Haven A.& B. Delorey 11-20 40 Exeter Exeter Hospital parking lot G. Prazar 11-24 207 Northfield P. Hunt P. Hunt 11-30 85 Holderness Plymouth State College field house J. Williams Bellamy R. WMA M. Suomala Tennessee Warbler 08-31 1 Dover Bellamy R. WMA M. Suomala Tennessee Warbler 08-03 1 Holderness US Forest Service lot J. Williams 09-07 3 Windham Mitchell Pond M. Harvey 09-12 1 Durham Foss Farm R. Suomala 09-14 3 Windham Castle Hill Rd. M. Harvey 09-21 1 Northfield Northfield census route P. Hunt 10-20 1 Chester Derry Rd. A. & B. Delorey 10-20 1 Windham Castle Hill Rd. M. Harvey 08-19 8 Pittsburg Big Brook Bog Rd. E. Nielsen <td>10-03</td> <td>150</td> <td>Plymouth</td> <td>Hatch Plaza</td> <td>J. Williams</td>	10-03	150	Plymouth	Hatch Plaza	J. Williams
11-2040ExeterExeter Hospital parking lotG. Prazar P. Hunt11-24207NorthfieldPlymouth State College field houseJ. WilliamsBlue-winged Warbler08-311DoverBellamy R. WMAM. Suomala Bune-winged Warbler 08-311DoverBellamy R. WMAM. Suomala08-301SandwichGuinea Pond TrailT. Vazzano, et al.09-073WindhamMitchell PondM. Harvey09-121DurhamFoss FarmR. Suomala09-143WindhamCastle Hill Rd.M. Harvey09-211NorthfieldNorthfield census routeP. Hunt10-061Northfield census routeP. Hunt10-201ChesterDerry Rd.A. & & B. Delorey10-201WindhamCastle Hill Rd.M. HarveyNashvilleWarblerDiamond Ledge Rd.T. Vazzano09-145WindhamCastle Hill Rd.M. HarveyNashvilleWarblerDiamond Ledge Rd.T. Vazzano09-145WindhamCastle Hill Rd.M. Harvey09-157WindhamCastle Hill Rd.M. Harvey09-167WindhamCastle Hill Rd.M. Harvey09-171HaoverDartmouth College campusS. Sturup10-041HoldernessUS Forest Service officeJ. Williams10-051ConcordLoudon Rd. fields behind POR. & M. S	11-11	75	Concord	Locke Rd. near sod farm	R.& M. Suomala
11-24 207 Northfield P. Hunt 11-30 85 Holderness Plymouth State College field house J. Williams Blue-winged Warbler 08-31 1 Dover Bellamy R. WMA M. Suomala Tennessee Warbler 08-20 1 Sandwich Guinea Pond Trail T. Vazzano, et al. 09-03 1 Holderness US Forest Service lot J. Williams 09-07 3 Windham Mitchell Pond M. Harvey 09-12 1 Durham Foss Farm R. Suomala 09-14 3 Windham Castle Hill Rd. M. Harvey 09-21 1 Northfield Northfield census route P. Hunt 10-06 1 Northfield Northfield census route P. Hunt 02-01 1 Windham Castle Hill Rd. M. Harvey Nashville Warbler 08-19 8 Bits Brook Bog Rd. E. Nielsen 09-01 2 Sandwich Diamond Ledge Rd. T. Vazzano 09-14 09-14 5 Uebanon Boston Lot Lake	11-16	110	Chester	Hillside Haven	A.& B. Delorey
11-24 207 Northfield P. Hunt 11-30 85 Holderness Plymouth State College field house J. Williams Blue-winged Warbler 08-31 1 Dover Bellamy R. WMA M. Suomala Tennessee Warbler 08-20 1 Sandwich Guinea Pond Trail T. Vazzano, et al. 09-03 1 Holderness US Forest Service lot J. Williams 09-07 3 Windham Mitchell Pond M. Harvey 09-12 1 Durham Foss Farm R. Suomala 09-14 3 Windham Castle Hill Rd. M. Harvey 09-21 1 Northfield Northfield census route P. Hunt 10-06 1 Northfield Northfield census route P. Hunt 02-01 1 Windham Castle Hill Rd. M. Harvey Nashville Warbler 08-19 8 Bits Brook Bog Rd. E. Nielsen 09-01 2 Sandwich Diamond Ledge Rd. T. Vazzano 09-14 09-14 5 Uebanon Boston Lot Lake	11-20	40	Exeter	Exeter Hospital parking lot	G. Prazar
Blue-winged Warbler08-311DoverBellamy R. WMAM. SuomalaTennessee Warbler08-201SandwichGuinea Pond TrailT. Vazzano, et al.09-031HoldernessUS Forest Service lotJ. Williams09-073WindhamMitchell PondM. Harvey09-121DurhamFoss FarmR. Suomala09-143WindhamCastle Hill Rd.M. Harvey09-111NorthfieldNorthfield census routeP. Hunt10-061Northfield census routeP. Hunt07cange-crowned WarblerICastle Hill Rd.M. Harvey10-201ChesterDerry Rd.A. & B. Delorey10-201ChesterDerry Rd.M. HarveyNashvilleWarblerImamod Ledge Rd.T. Vazzano09-112SandwichDiamond Ledge Rd.T. Vazzano09-122SandwichDiamond Ledge Rd.T. Vazzano09-145WindhamCastle Hill Rd.M. Harvey09-155LebanonBoston Lot LakeS. Sturup10-041HoldernessUS Forest Service officeJ. Williams10-071MorthfieldNorthfield census routeP. HuntNorthfield10-041HoldernessUS Forest Service officeJ. Williams10-071HanoverDartmouth College campusS. Sturup10-271<	11-24	207	Northfield		P. Hunt
08-31IDoverBellamy R. WMAM. SuomalaTennessee Warbler08-201SandwichGuinea Pond TrailT. Vazzano, et al.09-031HoldernessUS Forest Service lotJ. Williams09-073WindhamMitchell PondM. Harvey09-121DurhamFoss FarmR. Suomala09-143WindhamCastle Hill Rd.M. Harvey09-211NorthfieldNorthfield census routeP. HuntOrange-crowned WarblerOrange-crowned Warbler10-201ChesterDerry Rd.A. & B. Delorey10-201ChesterDerry Rd.M. HarveyNashville Warbler08-198PittsburgBig Brook Bog Rd.E. Nielsen09-112SandwichDiamond Ledge Rd.T. Vazzano09-122SandwichDiamond Ledge Rd.T. Vazzano09-135LebanonBoston Lot LakeS. Sturup09-145VindhamCastle Hill Rd.M. Harvey09-157WindhamCastle Hill Rd.M. Harvey09-161HoldernessUS Forest Service officeJ. Williams10-041HoldernessUS Forest Service officeJ. Williams10-071HanoverDartmouth College campusS. Sturup10-271NorthfieldNorthfield census routeP. HuntNorthfield<	11-30	85	Holderness	Plymouth State College field house	J. Williams
08-31IDoverBellamy R. WMAM. SuomalaTennessee Warbler08-201SandwichGuinea Pond TrailT. Vazzano, et al.09-031HoldernessUS Forest Service lotJ. Williams09-073WindhamMitchell PondM. Harvey09-121DurhamFoss FarmR. Suomala09-143WindhamCastle Hill Rd.M. Harvey09-211NorthfieldNorthfield census routeP. HuntOrange-crowned WarblerOrange-crowned Warbler10-201ChesterDerry Rd.A. & B. Delorey10-201ChesterDerry Rd.M. HarveyNashville Warbler08-198PittsburgBig Brook Bog Rd.E. Nielsen09-112SandwichDiamond Ledge Rd.T. Vazzano09-122SandwichDiamond Ledge Rd.T. Vazzano09-135LebanonBoston Lot LakeS. Sturup09-145VindhamCastle Hill Rd.M. Harvey09-157WindhamCastle Hill Rd.M. Harvey09-161HoldernessUS Forest Service officeJ. Williams10-041HoldernessUS Forest Service officeJ. Williams10-071HanoverDartmouth College campusS. Sturup10-271NorthfieldNorthfield census routeP. HuntNorthfield<	Blue-v	vinge	d Warbler		
Tennessee WarblerTennessee Warbler08-201SandwichGuinea Pond TrailT. Vazzano, et al.09-031HoldernessUS Forest Service lotJ. Williams09-073WindhamMitchell PondM. Harvey09-121DurhamFoss FarmR. Suomala09-143WindhamCastle Hill Rd.M. Harvey09-121NorthfieldNorthfield census routeP. Hunt10-061NorthfieldNorthfield census routeP. HuntOrange-crowned Warbler10-201ChesterDerry Rd.A. & B. Delorey10-201WindhamCastle Hill Rd.M. HarveyNashville Warbler08-198PittsburgBig Brook Bog Rd.E. Nielsen09-012SandwichDiamond Ledge Rd.T. Vazzano09-145WindhamCastle Hill Rd.M. Harvey09-157WindhamCastle Hill Rd.M. Harvey09-167WindhamCastle Hill Rd.M. Harvey09-185LebanonBorston Lot LakeS. Sturup10-071HanoverDartmouth College campusS. Sturup10-071HanoverDartmouth College campusS. Sturup10-271NorthfieldNorthfield census routeP. HuntNorthfield09-122DurhamCastle Hill Rd.M. Harvey <td< td=""><td></td><td>-</td><td></td><td>Bellamy R WMA</td><td>M Suomala</td></td<>		-		Bellamy R WMA	M Suomala
08-201SandwichGuinea Pond TrailT. Vazzano, et al. $09-03$ 1HoldernessUS Forest Service lotJ. Williams $09-07$ 3WindhamMitchell PondM. Harvey $09-12$ 1DurhamFoss FarmR. Suomala $09-14$ 3WindhamCastle Hill Rd.M. Harvey $09-11$ 1NorthfieldP. Hunt $10-06$ 1NorthfieldNorthfield census routeP. Hunt $10-06$ 1ChesterDerry Rd.A. & B. Delorey $10-20$ 1ChesterDerry Rd.M. HarveyNashvilleWarblerCastle Hill Rd.M. Harvey $10-20$ 1WindhamCastle Hill Rd.M. Harvey $Nashville$ WarblerCastle Hill Rd.M. Harvey $09-11$ 2SandwichDiamond Ledge Rd.T. Vazzano $09-11$ 5WindhamCastle Hill Rd.M. Harvey $09-16$ 7WindhamCastle Hill Rd.M. Harvey $09-16$ 7WindhamCastle Hill Rd.M. Harvey $09-16$ 7WindhamCastle Hill Rd.M. Harvey $10-04$ 1HoldernessUS Forest Service officeJ. Williams $10-07$ 1HanoverDartmouth College campusS. Sturup $10-07$ 1HanoverDartmouth College campusS. Sturup $10-07$ 1NorthfieldNorthfieldM. Harvey $99-16$ 2DurhamCastle Hill Rd.				Zenany in mint	
09-031HoldernessUS Forest Service lotJ. Williams09-073WindhamMitchell PondM. Harvey09-121DurhamFoss FarmR. Suomala09-143WindhamCastle Hill Rd.M. Harvey09-111NorthfieldNorthfield census routeP. Hunt10-061NorthfieldNorthfield census routeP. HuntOrange-crowned Warbler10-201ChesterDerry Rd.A. & B. Delorey10-201WindhamCastle Hill Rd.M. HarveyNashville Warbler08-198PittsburgBig Brook Bog Rd.E. Nielsen09-012SandwichDiamond Ledge Rd.T. Vazzano09-145WindhamCastle Hill Rd.M. Harvey09-157WindhamCastle Hill Rd.M. Harvey09-167WindhamCastle Hill Rd.M. Harvey09-167WindhamCastle Hill Rd.M. Harvey10-041HoldernessUS Forest Service officeJ. Williams10-051ConcordLoudon Rd. fields behind POR. & M. Suomala, et al.10-271NorthfieldNorthfield census routeP. HuntNorthfieldNorthfield09-122DurhamFoss Farm09-122DurhamCastle Hill Rd.M. Harvey09-122DurhamFoss FarmR. Suomala </td <td></td> <td></td> <td></td> <td>Guinas Bond Troil</td> <td>T Verzono, et al</td>				Guinas Bond Troil	T Verzono, et al
09-073WindhamMitchell PondM. Harvey09-121DurhamFoss FarmR. Suomala09-143WindhamCastle Hill Rd.M. Harvey09-211NorthfieldP. Hunt10-061NorthfieldNorthfield census routeP. HuntOrange-crowned Warbler10-201ChesterDerry Rd.A. & B. Delorey10-201ChesterDerry Rd.M. HarveyNashville WarblerNashville Warbler08-198PittsburgBig Brook Bog Rd.E. Nielsen09-012SandwichDiamond Ledge Rd.T. Vazzano09-145WindhamCastle Hill Rd.M. Harvey09-157WindhamCastle Hill Rd.M. Harvey09-167WindhamCastle Hill Rd.M. Harvey09-185LebanonBoston Lot LakeS. Sturup10-041HoldernessUS Forest Service officeJ. Williams10-071HanoverDartmouth College campusS. Sturup10-271NorthfieldNorthfield census routeP. HuntNorthfield09-122DurhamCastle Hill Rd.M. Harvey09-1418WindhamCastle Hill Rd.M. Harvey09-152DurhamCastle Hill Rd.M. Harvey09-1624WindhamCastle Hill Rd.M. Harvey09-16<		-			,
09-121DurhamFoss FarmR. Suomala09-143WindhamCastle Hill Rd.M. Harvey09-211NorthfieldP. Hunt10-061NorthfieldNorthfield census routeP. HuntOrange-crowned Warbler10-201ChesterDerry Rd.A. & B. Delorey10-201ChesterDerry Rd.M. HarveyNashville Warbler08-198PittsburgBig Brook Bog Rd.E. Nielsen09-012SandwichDiamond Ledge Rd.T. Vazzano09-145WindhamCastle Hill Rd.M. Harvey09-145LebanonBoston Lot LakeS. Sturup10-041HoldernessUS Forest Service officeJ. Williams10-061ConcordLoudon Rd. fields behind POR. & M. Suomala, et al.10-071HanoverDartmouth College campusS. Sturup10-271NorthfieldNorthfield census routeP. HuntNorthfield10-071HanoverDartmouth College campus10-271NorthfieldNorthfield census routeP. HuntNorthfield10-272DurhamFoss FarmR. Suomala10-274MindhamCastle Hill Rd.M. Harvey10-272DurhamCastle Hill Rd.M. Harvey10-272DurhamCastle Hill Rd.M. Harvey <t< td=""><td></td><td></td><td></td><td></td><td></td></t<>					
09-143Windham NorthfieldCastle Hill Rd.M. Harvey P. Hunt09-211NorthfieldNorthfield census routeP. Hunt10-061NorthfieldNorthfield census routeP. HuntOrange-crowned Warbler10-201ChesterDerry Rd.A. & B. Delorey10-201WindhamCastle Hill Rd.M. HarveyNashville Warbler08-198PittsburgBig Brook Bog Rd.E. Nielsen09-012SandwichDiamond Ledge Rd.T. Vazzano09-145WindhamCastle Hill Rd.M. Harvey09-167WindhamCastle Hill Rd.M. Harvey09-185LebanonBoston Lot LakeS. Sturup10-041HoldernessUS Forest Service officeJ. Williams10-071HanoverDartmouth College campusS. Sturup10-271NorthfieldNorthfield census routeP. HuntNortherrelOgen 209-122DurhamCastle Hill Rd.M. Harvey09-1418WindhamCastle Hill Rd.M. Harvey09-142DurhamCastle Hill Rd.M. Harvey09-142DurhamCastle Hill Rd.M. Harvey09-142DurhamCastle Hill Rd.M. Harvey09-142DurhamCastle Hill Rd.M. Harvey09-1418WindhamCas					2
09-211NorthfieldP. Hunt10-061NorthfieldNorthfield census routeP. HuntOrange-crowned Warbler10-201ChesterDerry Rd.A. & B. Delorey10-201WindhamCastle Hill Rd.M. HarveyNashville Warbler08-198PittsburgBig Brook Bog Rd.E. Nielsen09-012SandwichDiamond Ledge Rd.T. Vazzano09-145WindhamCastle Hill Rd.M. Harvey09-167WindhamCastle Hill Rd.M. Harvey09-185LebanonBoston Lot LakeS. Sturup10-041HoldernessUS Forest Service officeJ. Williams10-071HanoverDartmouth College campusS. Sturup10-271NorthfieldNorthfield census routeP. HuntNorthern Parula09-122DurhamFoss FarmR. Suomala09-122DurhamCastle Hill Rd.M. Harvey09-1418WindhamCastle Hill Rd.M. Harvey09-142DurhamCastle Hill Rd.M. Harvey09-122RyeStar IslandM. Harvey09-1418WindhamCastle Hill Rd.M. Harvey09-1524WindhamCastle Hill Rd.M. Harvey09-1624WindhamCastle Hill Rd.M. Harvey09-1624WindhamCastle Hil					
10-061NorthfieldNorthfield census routeP. HuntOrange-crowned WarblerDerry Rd.A. & B. Delorey10-201ChesterDerry Rd.A. & B. Delorey10-201WindhamCastle Hill Rd.M. HarveyNashville WarblerBig Brook Bog Rd.E. Nielsen08-198PittsburgBig Brook Bog Rd.E. Nielsen09-012SandwichDiamond Ledge Rd.T. Vazzano09-145WindhamCastle Hill Rd.M. Harvey09-157WindhamCastle Hill Rd.M. Harvey09-167WindhamCastle Hill Rd.M. Harvey09-185LebanonBoston Lot LakeS. Sturup10-041HoldernessUS Forest Service officeJ. Williams10-051ConcordLoudon Rd. fields behind POR. & M. Suomala, et al.10-071HanoverDartmouth College campusS. Sturup10-271NorthfieldNorthfield census routeP. HuntNortherrParula09-122DurhamCastle Hill Rd.M. Harvey09-1624WindhamCastle Hill Rd.M. Harvey09-292RyeStar IslandM. Suomala, R. Woodward, et al.10-042HoldernessUS Forest Service officeJ. Williams11-031RyeOdiorne Pt. St. Pk.R. Quinn, G. Robbins,				Castle Hill Rd.	2
Orange-crowned Warbler10-201ChesterDerry Rd.A. & B. Delorey10-201WindhamCastle Hill Rd.M. HarveyNashville Warbler08-198PittsburgBig Brook Bog Rd.E. Nielsen09-012SandwichDiamond Ledge Rd.T. Vazzano09-145WindhamCastle Hill Rd.M. Harvey09-167WindhamCastle Hill Rd.M. Harvey09-167WindhamCastle Hill Rd.M. Harvey09-167WindhamCastle Hill Rd.M. Harvey09-167WindhamCastle Hill Rd.M. Harvey10-041HoldernessUS Forest Service officeJ. Williams10-061ConcordLoudon Rd. fields behind POR. & M. Suomala, et al.10-071HanoverDartmouth College campusS. Sturup10-271NorthfieldNorthfield census routeP. HuntNortherem Parula09-122DurhamCastle Hill Rd.M. Harvey09-1418WindhamCastle Hill Rd.M. Harvey09-241ConcordLocke Rd. sod farmsR. & M. Suomala09-292RyeStar IslandM. Suomala, R. Woodward, et al.10-042HoldernessUS Forest Service officeJ. Williams11-031RyeOdiorne Pt. St. Pk.R. Quinn, G. Robbins,				Northfield conque route	
10-201ChesterDerry Rd.A. & B. Delorey10-201WindhamCastle Hill Rd.M. HarveyNashville Warbler08-198PittsburgBig Brook Bog Rd.E. Nielsen09-012SandwichDiamond Ledge Rd.T. Vazzano09-145WindhamCastle Hill Rd.M. Harvey09-167WindhamCastle Hill Rd.M. Harvey09-167WindhamCastle Hill Rd.M. Harvey09-185LebanonBoston Lot LakeS. Sturup10-041HoldernessUS Forest Service officeJ. Williams10-061ConcordLoudon Rd. fields behind POR. & M. Suomala, et al.10-071HanoverDartmouth College campusS. Sturup10-271NorthfieldNorthfield census routeP. HuntNorthern Parula09-122DurhamFoss FarmR. Suomala09-1418WindhamCastle Hill Rd.M. Harvey09-1624WindhamCastle Hill Rd.M. Harvey09-1624WindhamCastle Hill Rd.M. Harvey09-292RyeStar IslandM. Suomala, R. Woodward, et al.10-042HoldernessUS Forest Service officeJ. Williams11-031RyeOdiorne Pt. St. Pk.R. Quinn, G. Robbins,		-		Norumeia census route	P. Hulli
10-201WindhamCastle Hill Rd.M. HarveyNashville Warbler08-198PittsburgBig Brook Bog Rd.E. Nielsen09-012SandwichDiamond Ledge Rd.T. Vazzano09-145WindhamCastle Hill Rd.M. Harvey09-167WindhamCastle Hill Rd.M. Harvey09-167WindhamCastle Hill Rd.M. Harvey09-167WindhamCastle Hill Rd.M. Harvey09-167WindhamCastle Hill Rd.M. Harvey09-185LebanonBoston Lot LakeS. Sturup10-041HoldernessUS Forest Service officeJ. Williams10-061ConcordLoudon Rd. fields behind POR. & M. Suomala, et al.10-071HanoverDartmouth College campusS. Sturup10-271NorthfieldNorthfield census routeP. HuntNorthern Parula09-122DurhamFoss FarmR. Suomala09-1418WindhamCastle Hill Rd.M. Harvey09-241ConcordLocke Rd. sod farmsR. & M. Suomala09-292RyeStar IslandM. Suomala, R. Woodward, et al.10-042HoldernessUS Forest Service officeJ. Williams11-031RyeOdiorne Pt. St. Pk.R. Quinn, G. Robbins,	-	-			
Nashville WarblerBig Brook Bog Rd.E. Nielsen08-198PittsburgBig Brook Bog Rd.E. Nielsen09-012SandwichDiamond Ledge Rd.T. Vazzano09-145WindhamCastle Hill Rd.M. Harvey09-167WindhamCastle Hill Rd.M. Harvey09-185LebanonBoston Lot LakeS. Sturup10-041HoldernessUS Forest Service officeJ. Williams10-061ConcordLoudon Rd. fields behind POR. & M. Suomala, et al.10-071HanoverDartmouth College campusS. Sturup10-271NorthfieldNorthfield census routeP. HuntNorthfieldMathematical Mathematical Mathe				•	
08-198PittsburgBig Brook Bog Rd.E. Nielsen09-012SandwichDiamond Ledge Rd.T. Vazzano09-145WindhamCastle Hill Rd.M. Harvey09-167WindhamCastle Hill Rd.M. Harvey09-185LebanonBoston Lot LakeS. Sturup10-041HoldernessUS Forest Service officeJ. Williams10-061ConcordLoudon Rd. fields behind POR. & M. Suomala, et al.10-071HanoverDartmouth College campusS. Sturup10-271NorthfieldNorthfield census routeP. HuntNorthern Parula09-122DurhamFoss FarmR. Suomala09-1418WindhamCastle Hill Rd.M. Harvey09-1624WindhamCastle Hill Rd.M. Harvey09-241ConcordLocke Rd. sod farmsR.& M. Suomala09-292RyeStar IslandM. Suomala, R. Woodward, et al.10-042HoldernessUS Forest Service officeJ. Williams11-031RyeOdiorne Pt. St. Pk.R. Quinn, G. Robbins,	10-20	1	Windham	Castle Hill Rd.	M. Harvey
09-012SandwichDiamond Ledge Rd.T. Vazzano09-145WindhamCastle Hill Rd.M. Harvey09-167WindhamCastle Hill Rd.M. Harvey09-167WindhamCastle Hill Rd.M. Harvey09-185LebanonBoston Lot LakeS. Sturup10-041HoldernessUS Forest Service officeJ. Williams10-061ConcordLoudon Rd. fields behind POR. & M. Suomala, et al.10-071HanoverDartmouth College campusS. Sturup10-271NorthfieldNorthfield census routeP. HuntNorthern Parula09-122DurhamFoss FarmR. Suomala09-1624WindhamCastle Hill Rd.M. Harvey09-292RyeStar IslandM. Suomala, R. Woodward, et al.10-042HoldernessUS Forest Service officeJ. Williams11-031RyeOdiorne Pt. St. Pk.R. Quinn, G. Robbins,	Nashv	ville V	Varbler		
09-145WindhamCastle Hill Rd.M. Harvey09-167WindhamCastle Hill Rd.M. Harvey09-185LebanonBoston Lot LakeS. Sturup10-041HoldernessUS Forest Service officeJ. Williams10-061ConcordLoudon Rd. fields behind POR. & M. Suomala, et al.10-071HanoverDartmouth College campusS. Sturup10-271NorthfieldNorthfield census routeP. HuntNorthern Parula09-122DurhamFoss FarmR. Suomala09-1418WindhamCastle Hill Rd.M. Harvey09-241ConcordLocke Rd. sod farmsR.& M. Suomala09-292RyeStar IslandM. Suomala, R. Woodward, et al.10-042HoldernessUS Forest Service officeJ. Williams11-031RyeOdiorne Pt. St. Pk.R. Quinn, G. Robbins,	08-19	8	Pittsburg	Big Brook Bog Rd.	E. Nielsen
09-145WindhamCastle Hill Rd.M. Harvey09-167WindhamCastle Hill Rd.M. Harvey09-185LebanonBoston Lot LakeS. Sturup10-041HoldernessUS Forest Service officeJ. Williams10-061ConcordLoudon Rd. fields behind POR. & M. Suomala, et al.10-071HanoverDartmouth College campusS. Sturup10-271NorthfieldNorthfield census routeP. HuntNorthern Parula09-122DurhamFoss FarmR. Suomala09-1624WindhamCastle Hill Rd.M. Harvey09-292RyeStar IslandM. Suomala, R. Woodward, et al.10-042HoldernessUS Forest Service officeJ. Williams11-031RyeOdiorne Pt. St. Pk.R. Quinn, G. Robbins,	09-01	2	Sandwich		T. Vazzano
09-185LebanonBoston Lot LakeS. Sturup10-041HoldernessUS Forest Service officeJ. Williams10-061ConcordLoudon Rd. fields behind POR. & M. Suomala, et al.10-071HanoverDartmouth College campusS. Sturup10-271NorthfieldNorthfield census routeP. HuntNorthern Parula09-122DurhamFoss FarmR. Suomala09-1418WindhamCastle Hill Rd.M. Harvey09-241ConcordLocke Rd. sod farmsR. & M. Suomala09-292RyeStar IslandM. Suomala, R. Woodward, et al.10-042HoldernessUS Forest Service officeJ. Williams11-031RyeOdiorne Pt. St. Pk.R. Quinn, G. Robbins,	09-14	5	Windham		M. Harvey
09-185LebanonBoston Lot LakeS. Sturup10-041HoldernessUS Forest Service officeJ. Williams10-061ConcordLoudon Rd. fields behind POR. & M. Suomala, et al.10-071HanoverDartmouth College campusS. Sturup10-271NorthfieldNorthfield census routeP. HuntNorthern Parula09-122DurhamFoss FarmR. Suomala09-1418WindhamCastle Hill Rd.M. Harvey09-241ConcordLocke Rd. sod farmsR. & M. Suomala09-292RyeStar IslandM. Suomala, R. Woodward, et al.10-042HoldernessUS Forest Service officeJ. Williams11-031RyeOdiorne Pt. St. Pk.R. Quinn, G. Robbins,	09-16	7	Windham	Castle Hill Rd.	M. Harvey
10-041HoldernessUS Forest Service officeJ. Williams10-061ConcordLoudon Rd. fields behind POR. & M. Suomala, et al.10-071HanoverDartmouth College campusS. Sturup10-271NorthfieldNorthfield census routeP. HuntNorthern Parula09-122DurhamFoss FarmR. Suomala09-1418WindhamCastle Hill Rd.M. Harvey09-241ConcordLocke Rd. sod farmsR.& M. Suomala09-292RyeStar IslandM. Suomala, R. Woodward, et al.10-042HoldernessUS Forest Service officeJ. Williams11-031RyeOdiorne Pt. St. Pk.R. Quinn, G. Robbins,	09-18	5	Lebanon	Boston Lot Lake	•
10-071Hanover NorthfieldDartmouth College campus Northfield census routeS. Sturup P. HuntNorthern ParulaFoss FarmR. Suomala09-122DurhamFoss FarmR. Suomala09-1418WindhamCastle Hill Rd.M. Harvey09-1624WindhamCastle Hill Rd.M. Harvey09-241ConcordLocke Rd. sod farmsR.& M. Suomala09-292RyeStar IslandM. Suomala, R. Woodward, et al.10-042HoldernessUS Forest Service officeJ. Williams11-031RyeOdiorne Pt. St. Pk.R. Quinn, G. Robbins,	10-04	1	Holderness	US Forest Service office	
10-071Hanover NorthfieldDartmouth College campus Northfield census routeS. Sturup P. HuntNorthern ParulaFoss FarmR. Suomala09-122DurhamFoss FarmR. Suomala09-1418WindhamCastle Hill Rd.M. Harvey09-1624WindhamCastle Hill Rd.M. Harvey09-241ConcordLocke Rd. sod farmsR.& M. Suomala09-292RyeStar IslandM. Suomala, R. Woodward, et al.10-042HoldernessUS Forest Service officeJ. Williams11-031RyeOdiorne Pt. St. Pk.R. Quinn, G. Robbins,	10-06	1	Concord	Loudon Rd. fields behind PO	R. & M. Suomala, et al.
10-271NorthfieldNorthfield census routeP. HuntNorthern Parula09-122DurhamFoss FarmR. Suomala09-1418WindhamCastle Hill Rd.M. Harvey09-1624WindhamCastle Hill Rd.M. Harvey09-241ConcordLocke Rd. sod farmsR.& M. Suomala09-292RyeStar IslandM. Suomala, R. Woodward, et al.10-042HoldernessUS Forest Service officeJ. Williams11-031RyeOdiorne Pt. St. Pk.R. Quinn, G. Robbins,	10-07	1	Hanover	Dartmouth College campus	
09-122DurhamFoss FarmR. Suomala09-1418WindhamCastle Hill Rd.M. Harvey09-1624WindhamCastle Hill Rd.M. Harvey09-241ConcordLocke Rd. sod farmsR.& M. Suomala09-292RyeStar IslandM. Suomala, R. Woodward, et al.10-042HoldernessUS Forest Service officeJ. Williams11-031RyeOdiorne Pt. St. Pk.R. Quinn, G. Robbins,	10-27	1	Northfield		P. Hunt
09-122DurhamFoss FarmR. Suomala09-1418WindhamCastle Hill Rd.M. Harvey09-1624WindhamCastle Hill Rd.M. Harvey09-241ConcordLocke Rd. sod farmsR.& M. Suomala09-292RyeStar IslandM. Suomala, R. Woodward, et al.10-042HoldernessUS Forest Service officeJ. Williams11-031RyeOdiorne Pt. St. Pk.R. Quinn, G. Robbins,	North	ern P	arula		
09-1624WindhamCastle Hill Rd.M. Harvey09-241ConcordLocke Rd. sod farmsR.& M. Suomala09-292RyeStar IslandM. Suomala, R. Woodward, et al.10-042HoldernessUS Forest Service officeJ. Williams11-031RyeOdiorne Pt. St. Pk.R. Quinn, G. Robbins,	09-12	2	Durham	Foss Farm	R. Suomala
09-1624WindhamCastle Hill Rd.M. Harvey09-241ConcordLocke Rd. sod farmsR.& M. Suomala09-292RyeStar IslandM. Suomala, R. Woodward, et al.10-042HoldernessUS Forest Service officeJ. Williams11-031RyeOdiorne Pt. St. Pk.R. Quinn, G. Robbins,					
09-241ConcordLocke Rd. sod farmsR.& M. Suomala09-292RyeStar IslandM. Suomala, R. Woodward, et al.10-042HoldernessUS Forest Service officeJ. Williams11-031RyeOdiorne Pt. St. Pk.R. Quinn, G. Robbins,					2
09-292RyeStar IslandM. Suomala, R. Woodward, et al.10-042HoldernessUS Forest Service officeJ. Williams11-031RyeOdiorne Pt. St. Pk.R. Quinn, G. Robbins,					
et al.10-042HoldernessUS Forest Service office11-031RyeOdiorne Pt. St. Pk.R. Quinn, G. Robbins,					
11-03 1 Rye Odiorne Pt. St. Pk. R. Quinn, G. Robbins,			2		
	10-04	2	Holderness	US Forest Service office	J. Williams
Capital Area Chapter FT	11-03	1	Rye	Odiorne Pt. St. Pk.	
					Capital Area Chapter FT

31

Yellow			location	observer(s)
	Wa	rbler		
09-14	1	Concord	Birch St. gardens off Clinton St.	R.& M. Suomala
09-14	2	Windham	Castle Hill Rd.	M. Harvey
09-15	2	Exeter	wastewater treatment plant	R.& M. Suomala
09-15	1	Northfield	Northfield census route	P. Hunt
09-29	1	Rye	Star Island	M. Suomala, R. Woodward,
Ch		de d Marshier		et al.
Cnestn 08-22	UT-SI 12	ded Warbler Pittsburg	Big Brook Bog Rd.	E. Nielsen
08-30	6	Sandwich	Diamond Ledge Rd.	T. Vazzano
09-03	6	Gilsum	Hammond Hollow	M. Wright
09-18	7	Lebanon	Boston Lot Lake	S. Sturup
09-21	1	Northfield	Northfield census route	P. Hunt
09-21	1	Concord	Locke Rd. sod farms	R. & M. Suomala
Maanc	olia V	Varbler		
08-19	37	Pittsburg	Big Brook Bog Rd.	E. Nielsen
09-16	12	Windham	Castle Hill Rd.	M. Harvey
09-18	4	Lebanon	Boston Lot Lake	S. Sturup
09-18	5	Sandwich	Guinea Pond Trail	T. Vazzano, B. Bruni
09-21	2	Northfield	Northfield census route	P. Hunt
Cape N	۸ay	Warbler		
08-23	1	Pittsburg	Perry Stream Rd.	E. Nielsen
09-16	2	Plymouth	Fairgrounds & Beech Hill Rd.	J. Williams
09-18	1	Windham	Castle Hill Rd.	M. Harvey
09-23	1	Columbia	residence	D. Killam
09-23	1	Hopkinton	Elm Brook Park	M. Suomala
10-03	1	Jefferson	Cherry Pond	S. & M. Turner
Black-t	hroc	ited Blue Wark	bler	
08-19	14	Pittsburg	Big Brook Bog Rd.	E. Nielsen
08-31	6	Lyme	Dorchester Rd.	S. Sturup
09-14	7	Windham	Castle Hill Rd.	M. Harvey
09-18	9	Windham	Castle Hill Rd.	M. Harvey
09-21	3	Northfield	Northfield census route	P. Hunt
09-29	7	Rye	Star Island	M. Suomala, R. Woodward,
10-27	1	Rye	Odiorne Pt. St. Pk.	et al. S. Mirick, J. Lawrence
		ped Warbler		· · · · · · ·
09-21	26	Northfield	Northfield census route	P. Hunt
10-06	65	Northfield	Northfield census route	P. Hunt
10-13		Concord	Turkey Pond	R. Woodward
10-14	50	Kensington	South Rd.	G. Gavutis, Jr.
10-15	50	Kensington	Rt. 107 residence, South Rd.	G. Gavutis
10-20	45	Concord	Turkey Pond	R. Woodward
10-27	7	Northfield	Northfield census route	P. Hunt
11-10	6	Concord	Turkey Pond	R. Woodward
Black-1	hroc	ited Green Wa	rbler	
		Pittsburg	Big Brook Bog Rd.	E. Nielsen
08-22	24	Philsburg	DIG DIOOK DOG KU.	E. MEISEII
	24 6	Lyme	Dorchester Rd.	S. Sturup

date	#	town	location	observer(s)
09-21	4	Northfield	Northfield census route	P. Hunt
09-26	4	Holderness	US Forest Service lot	J. Williams, D. Batchelder
09-29	3	Rye	Star Island	M. Suomala, R. Woodward,
		2		et al.
10-01	2	Hanover	N. Balch St.	S. Sturup
10-03	1	Northfield	Northfield census route	P. Hunt
Blackb	urni	an Warbler		
08-19	21	Pittsburg	Big Brook Bog Rd.	E. Nielsen
08-20	4	Sandwich	Guinea Pond Trail	T. Vazzano, et al.
08-23	2	Lyman	Dodge Pond	S. & M. Turner
08-31	2	Lyme	Dorchester Rd.	S. Sturup
09-06	2	Windham	Castle Hill Rd.	M. Harvey
09-10	2	Windham	Castle Hill Rd.	M. Harvey
09-18	3	Lebanon	Boston Lot L.	S. Sturup
			Doston Dot E.	5. Sturup
Pine W			Smith Dd	C Sturme
09-14	8	Hanover	Smith Rd. Ding Cata & Baggh Hill Rdg	S. Sturup
09-16	9	Plymouth	Pine Gate & Beech Hill Rds.	J. Williams
09-18	8 4	Lebanon Northfield	Boston Lot Lake	S. Sturup
09-21			Northfield census route	P. Hunt
10-06	2	Northfield	Northfield census route	P. Hunt
10-08	2	Windham	Castle Hill Rd.	M. Harvey
11-12	1	Hanover	Smith Rd.	S. Sturup
Prairie		rbler		
08-17	5	Windham	Castle Hill Rd.	M. Harvey
09-15	1	Northfield	Northfield census route	P. Hunt
09-21	1	Concord	Concord Airport	R. & M. Suomala
09-23	1	Hopkinton	Elm Brook Park	M. Suomala
Palm V	Varb	ler		
09-14	2	Concord	Birch St. gardens off Clinton St.	R. & M. Suomala
09-15	2	Sandwich	Thompson WS	T. Vazzano
09-29	5	Rye	Star Island	M. Suomala, R. Woodward, et al.
10-06	11	Windham	Landry's Field	M. Harvey, B. Griffith
10-06	25	Concord	Loudon Rd. fields behind PO	R. & M. Suomala, et al.
10-13	10	Concord	Turkey Pond	R. Woodward
10-19	20	Concord	Loudon Rd. fields behind PO	R. & M. Suomala,
10-28	4	Dover	Bellomy D W/MA	R. Woodward M. Suomala
		Dover	Bellamy R. WMA	wi. Suomana
-		ed Warbler		N 11
		Windham	Mitchell Pond	M. Harvey
09-14	4	Windham	Castle Hill Rd.	M. Harvey
09-16	4	Windham	Castle Hill Rd.	M. Harvey
09-17	1	Chichester	Mason Brook area	R.& M. Suomala
09-17	1	Allenstown	Bear Brook St. Pk.	M. Suomala
09-18	1	Hanover	Smith Rd.	S. Sturup
09-23	2	Windham	Castle Hill Rd.	M. Harvey
00.04	1	Weare	Clough St. Pk.	M.Suomala
09-26 09-29	2	Rye	Star Island	M. Suomala, R. Woodward,

date	#	town	location	observer(s)
Blackp	oll V	Varbler		
08-19	12	Pittsburg	Big Brook Bog Rd.	E. Nielsen
09-21	4	Northfield	Northfield census route	P. Hunt
09-23	2	Gilsum	Hammond Hollow	M. Wright
09-23	6	Hopkinton	Elm Brook Park	M.Suomala
09-24	2	Concord	Locke Rd. sod farms	R. & M. Suomala
09-25	3	Hanover	E. Wheelock St.	S. Sturup
09-29	7	Rye	Star Island	M. Suomala, R. Woodward,
		5		et al.
10-02	5	Hanover	E. Wheelock St.	S. Sturup
10-06	1	Northfield	Northfield census route	P. Hunt
10-07	2	Hanover	Dartmouth College campus	S. Sturup
10-14	1	Rye	Odiorne Pt.	S. Mirick, J. Lawrence
Black-	and-	white Warbler		
08-11	7	Northfield	Northfield census route	P. Hunt
08-31	2	Dover	Bellamy R. WMA	M. Suomala
09-03	3	Gilsum	Hammond Hollow	M. Wright
09-03		Lebanon	Boston Lot Lake	S. Sturup
09-29	1	Rye	Star Island	M. Suomala, R. Woodward,
09-29	1	Кус	Stai Island	et al.
Amoria		edstart		
Americ 08-04	an k 4		No. 46 Cold comments	D. Hunt
	-	Northfield	Northfield census route	P. Hunt
09-12	14	Windham	Castle Hill Rd.	M. Harvey
09-12	2	Durham	Foss Farm	R. Suomala
09-18	3	Lebanon	Boston Lot Lake	S. Sturup
09-29	3	Rye	Star Island	M. Suomala, R. Woodward, et al.
Ovenb	ind			ot ul.
		V	Cardh Dal anaiden an	C Countin In
08-19	1	Kensington	South Rd. residence	G. Gavutis, Jr.
08-30	2	Sandwich	Diamond Ledge Rd.	T. Vazzano
09-24	1	Concord	Locke Rd. sod farms	R. & M. Suomala
09-29	1	Holderness	fields & wetlands s. of Rt. 175A	J. Williams
Northe	ern V	Vaterthrush		
08-05	1	Rye	Star Island	J. Taylor
08-12	1	Windham	Castle Hill Rd.	M. Harvey
08-17	1	Exeter	wastewater treatment plant	P. Hunt
08-31	1	Dover	Bellamy R. WMA	M. Suomala
09-14	1	Concord	Birch St. gardens, off Clinton St.	R. & M. Suomala
09-15	1	Exeter	wastewater treatment plant	R. & M. Suomala
Connee	cticut	Warbler		
09-15	1	E. Kingston	South Rd.	D. Finch
09-20	1	Windham	Castle Hill & Lancaster Rds. jct.	M. Harvey
09-24	1	Keene	near Keene airport, just off Airport Rd.	
Mourn	ing \	Varbler		
08-18	1	Holderness	wetlands s. of Rt. 175A	J. Williams
08-31	1	Lyme	Dorchester Rd.	S. Sturup
	-	J .	· · · · · · · ·	· · · · r

date	#	town	location	observer(s)				
Comm	ion Ye	ellowthroat						
08-11	12	Northfield	Northfield census route	P. Hunt				
09-07	18	Windham	Mitchell Pond M. Harvey					
09-08	11	Lebanon	Boston Lot Lake	S. Sturup				
09-14	22	Windham	Castle Hill Rd.	M. Harvey				
09-18	15	Sandwich	Guinea Pond Trail	T. Vazzano, B. Bruni				
09-18	18	Lebanon	Boston Lot Lake	S. Sturup				
10-28	1	Dover	Bellamy R. WMA	M. Suomala				
Wilso	n′s W	arbler						
08-18	1	Holderness	wetlands s. of Rt. 175A	J. Williams				
08-20	1	Sandwich	Guinea Pond Trail	T. Vazzano, et al.				
08-22	2	Pittsburg	Big Brook Bog Rd.	E. Nielsen				
08-23	1	Pittsburg	Perry Stream Rd.	E. Nielsen				
08-24	1	Dorchester	Dorchester Rd.	S. Sturup				
08-24	1	Enfield	Cole Pond Trail	S. Sturup				
09-14	1	Concord	Birch St. gardens, off Clinton St.	R. & M. Suomala				
09-14	1	Windham	Castle Hill Rd.	M. Harvey				
09-14	1	Northfield	Northfield census route	P. Hunt				
09-13	1	Sandwich	Guinea Pond Trail	T. Vazzano, B. Bruni				
09-18	1	Holderness		J. Williams				
09-22	1		by Outback Driving Range Reservoir Rd.					
	1	Hanover	Star Island	S. Sturup				
09-29	3	Rye	Star Island	M. Suomala, R. Woodward et al.				
Canad	la Wa	arbler						
08-17	1	Concord	Turkey Pond survey	R. Woodward				
08-19	5	Pittsburg	Big Brook Bog Rd.	E. Nielsen				
08-22	5	Pittsburg	Deer Mountain Rd.	E. Nielsen				
08-24	1	Dorchester	Dorchester Rd.	S. Sturup				
08-25	1	Hanover	Blueberry Hill residence	K. Kluge				
08-23	1	Northfield	Northfield census route	P. Hunt				
09-02	1	Tamworth	Tall Pines Rd.					
09-07	1	Lebanon	Boston Lot Lake	J. Tewksbury				
	•		Boston Lot Lake	S. Sturup				
		asted Chat						
08-20	1	Rye	White and Seavey Is.	D. Hayward, M. Tarr				
08-24	1	Rye	White and Seavey Is.	D. Hayward, M. Tarr				
09-15	1	Exeter	wastewater treatment plant	R. & M. Suomala				
10-01	1	Chester	Derry Rd.	A. Delorey				
11-16	1	Seabrook	Beckmans Island	S. Mirick, J. Lawrence				
Warb	-							
00 15	100	Peterborough	Pack Monadnock summit	R. & M. Suomala				
09-15	30	Chichester	Mason Brook swamp	R. & M. Suomala				
09-15 09-17	50		Castle Hill Rd.	M. Harvey				
	120	Windham	Custie Inn Ru.	1v1. 11al v C y				
09-17		Windham Hanover	Blueberry Hill					
09-17 09-23	120			K. Kluge, T. Rosenmeier K. Kluge, T. Rosenmeier				

Sparrows, Blackbirds, and Finches

A sorghum field and adjacent corn fields in Concord held a tremendous concentration of sparrows through the fall, including a remarkable total of 600 White-throated Sparrows, 450 Savannah Sparrows, 300 Song Sparrows, and 250 Swamp Sparrows on October 6. All of these totals far exceed any previous high totals in the state over the last 12 years. The sorghum also held at least two of the four **Dickcissels** reported for



Harris' Sparrow by Sephen Mirick

the fall. A juvenile **Lark Sparrow** in Seabrook was a nice find; however, an adult **Harris's Sparrow** in Campton was the rarest bird for the fall. Cheryl Johnson found and photographed this bird at her feeder in Campton on November 17. She got the word out quickly on the internet and was able to share this bird with many birders as it stayed for several days before moving on.

The blackbird roost in Portsmouth was surveyed a couple of times in the fall; how-

ever, lesser amounts of Common Grackles were recorded than from the last two falls. An estimated 11,000 blackbirds were tallied in just 15 minutes from Salem, perhaps birds were heading to or from the huge blackbird roost in Methuen, Massachusetts. A couple of nice flocks of Rusty Blackbirds were recorded from Windham, with 129 recorded on October 10 the largest total recorded in the state in many years.

Finches were practically non-existent for the fall, with two Red Crossbills in Sandwich, a White-winged Crossbill in Plymouth, a Common Redpoll in Kensington, and a Pine Siskin in Rye the only "northern" finches reported south of the mountains!

date	#	town	location	observer(s)
Scarle	t Tan	ager		
08-24	1	Enfield	Cole Pond Trail	S. Sturup
09-07	2	Hanover	Smith Rd.	S. Sturup
09-13	1	Sandwich	Diamond Ledge Rd.	T. Vazzano
09-15	2	Northfield	Northfield census route	P. Hunt
09-28	1	Hanover	Smith Rd.	S. Sturup
10-01	1	Hanover	N. Balch St.	S. Sturup
Easter	n Tov	vhee		
08-17	27	Windham	Castle Hill Rd.	M. Harvey
08-24	3	Kensington	South Rd. residence	G. Gavutis, Jr.
08-25	3	Northfield	Northfield census route	P. Hunt
09-21	1	Northfield	Northfield census route	P. Hunt
10-11	1	Swanzey	Perry Farm, Taylor Hill	L. Kibler
10-13	1	Chichester	Smith Sanborn Rd.	R. & M. Suomala
10-20	1	Concord	Turkey Pond	R. Woodward
10-27	1	Concord	Turkey Pond	R. Woodward
Ameri	can T	ree Sparrow		
10-13	1	Bridgewater	Dick Brown Rd.	J. Williams
10-19	1	Concord	Loudon Rd. fields behind PO	R. & M. Suomala, R. Woodward

date	#	town	location	observer(s)
10-19	20	Concord	Eastside Dr.	B. Soule
10-28	4	Dover	Bellamy R. WMA	M. Suomala
11-01	40	Concord	Birch St. community gardens	R. Suomala
11-09	10	Windham	Mitchell Pond	M. Harvey
11-10	19	Northfield	Northfield census route	P. Hunt
11-16	25	Concord	Loudon Rd. fields behind PO	R. & M. Suomala
11-18	20	Exeter	wastewater treatment plant	M. Harvey
11-28	25	Lebanon	behind BJ's Plaza	S. Sturup
11-30	50	Concord	Loudon Rd. fields behind PO	R. Suomala
Chipp	ing S	parrow		
08-31	35	Lyme	Dorchester Rd.	S. Sturup
09-21	65	Northfield	Northfield census route	P. Hunt
09-28	35	Plymouth	Beech Hill Rd.	J. Williams
10-12	55	Plymouth	Pine Gate Rd.	J. & R. Williams
10-13	70	Northfield	Northfield census route	P. Hunt
10-28	3	Hanover	Smith Rd.	S. Sturup
Field S	Sparr	ow		-
)8-17	35	Windham	Castle Hill Rd.	M. Harvey
10-05	15	Windham	Castle Hill Rd.	M. Harvey
10-10	4	Gilsum	Hammond Hollow	M. Wright
10-19	2	Hanover	Smith Rd.	S. Sturup
11-08	1	Windham	Castle Hill Rd.	M. Harvey
	-	******		
	•	Concord	Loudon Dd habind DO	M. Suemele
10-09	1		Loudon Rd., behind PO	M. Suomala
10-19	2	Concord	Loudon Rd. fields behind PO	R. & M. Suomala,
10.01	1		TT'11 ' 1 TT	R. Woodward
10-21	1	Chester	Hillside Haven	B. Delorey
Lark S	ipa rro	w		
09-15	1	Seabrook	Hampton Harbor,	R. & M. Suomala, S. Mirick,
			Yankee Fisherman's Coop	J. Lawrence
javan	nah	Sparrow		
09-29	4	Rye	Star Island	M. Suomala, R. Woodward,
				et al.
10-05	40	Windham	Johnson's Farm	M. Harvey
10-06	450	Concord	Loudon Rd. fields behind PO	R.& M. Suomala, et al.
10-17	50	Durham	Moore fields, Rt. 155A	S. Mirick
10-29	50	Concord	Loudon Rd., fields behind PO	R.& M. Suomala
11-09	2	Windham	Mitchell Pond	M. Harvey
11-23	3	Concord	Loudon Rd., behind PO	M. Suomala
5avan	nah	Sparrow - Ips	wich subsp.	
11-10	2		NH coast	S. Mirick, BBC FT
Nelso	n's Sł	arp-tailed Sp	arrow	
08-20	1	Rye	Odiorne Pt. St. Pk.	M. Suomala
Fox S				
гох э ₁ 10-19	parro 1	Bow	Albin Rd.	L. Denoncourt
10-17	1	Canterbury	Baptist Hill Rd.	R. Quinn
10-24	1	Chichester	Smith Sanborn Rd.	R. & M. Suomala
10-24	1	Concord	Loudon Rd., behind PO	M. Suomala
	2	Northfield	Northfield census route	
10-27	2	norumeta	morumeta census route	P. Hunt

date	#	town	location	observer(s)
-		w—continued		
0-28	2	Concord	residence	R. Woodward
0-28	1	Nashua	Clovercrest Dr. residence	B. Harris
0-29	2	Concord	Loudon Rd. fields behind PO	R. & M. Suomala
0-30	16	New London	Pingree Rd.	A. & R. Vernon
1-01	1	Swanzey	Perry Farm, Taylor Hill	L. Kibler
1-08	1	Windham	Castle Hill Rd.	M. Harvey
1-18	1	Chichester	Smith Sanborn Rd.	R. & M. Suomala
1-18	1	Milford	Federal Hill Rd.	B. Becker
1-18	1	Kensington	South Rd. residence, Rt. 107	G. Gavutis, Jr.
1-18	1	Chichester	Smith Sanborn Rd.	M. Suomala
1-18	1	Canterbury	Rt. 93, Exit 18	M. Suomala
1-19	1	Salem	residence	K. Folsom
1-20	2	Durham	Durham Point Rd.	S. Mirick
1-24	4	Newmarket	Bay Rd.	H. Chary
Song	Sparr	ow		
0-06	20	Holderness	wetlands s. of Rt. 175A	J. Williams
0-06	300	Concord	Loudon Rd. fields behind PO	R. & M. Suomala, et al.
0-11	13	Gilsum	Hammond Hollow	M. Wright
0-13	36	Northfield	Northfield census route	P. Hunt
1-03	40	Concord	Loudon Rd. fields behind PO	R. & M. Suomala
1-30	25	Concord	Loudon Rd. fields behind PO	R. Suomala
.incolı	n's Sp	arrow		
9-18	3	Windham	Castle Hill Rd.	M. Harvey
9-29	3	Holderness	fields & wetlands s. of Rt. 175A	J. Williams
9-29	3	Rye	Star Island	M. Suomala, R. Woodward,
0 20	4	C	Dismond Lodes D 1	et al.
)9-30	4	Sandwich	Diamond Ledge Rd.	T. Vazzano
0-06	6	Concord	Loudon Rd. fields behind PO	R. & M. Suomala, et al.
0-17	5	Windham	Landry's Field	M. Harvey
1-03	1	Concord	Loudon Rd. fields behind PO	R. & M. Suomala
		arrow		
)9-29	2	Rye	Star Island	M. Suomala, R. Woodward, et al.
)9-30	12	Sandwich	Chicks Corner	T. Vazzano
0-06	250	Concord	Loudon Rd. fields behind PO	R. & M. Suomala, et al.
0-06	11	Northfield	Northfield census route	P. Hunt
0-13	8	Lebanon	Boston Lot Lake	S. Sturup
0-20	20	Windham	Castle Hill Rd.	M. Harvey
0-28	10	Dover	Bellamy R. WMA.	M. Suomala
1-11	2	Concord	Loudon Rd. fields behind PO	R. & M. Suomala
Vhite	-thro	ated Sparrow		
9-14	30	Wentworths Location	Lake Umbagog NWR	K. Babbit
9-29	30	Holderness	fields & wetlands s. of Rt. 175A	J. Williams
9-29	34	Lyme	Grant Brook	S. Sturup
0-03	33	Northfield	Northfield census route	P. Hunt
0-04	20	Holderness	US Forest Service office	J. Williams
0-06	600	Concord	Loudon Rd. fields behind PO	R. & M. Suomala, et al.
		Northfield	Northfield census route	P. Hunt
	108			
0-06	108 50	Gilsum	Hammond Hollow	M. Wright

#	town	location	observer(s)
110	Lebanon	Boston Lot Lake	S. Sturup
82	Northfield	Northfield census route	P. Hunt
29	Northfield	Northfield census route	P. Hunt
20	Dover	Bellamy R. WMA	M. Suomala
75	Concord	Loudon Rd. fields behind PO	R. & M. Suomala
50	Concord	Loudon Rd. fields behind PO	R. & M. Suomala
20	Concord	Loudon Rd. fields behind PO	R. Suomala
's Spe	arrow		
1		Perch Pond Rd. residence	C. Johnson
1	•	Perch Pond Rd. residence	J. Williams
1		Perch Pond Rd. residence	S. Mirick
1	Campton	Perch Pond Rd. residence	C. Johnson
-crow	-		
	-	fields & wetlands s of Rt 175A	J. Williams
7	Rye	Star Island	M. Suomala, R. Woodward, et al.
1	Plymouth	Fairgrounds Rd. wetlands	J. Williams, D. Batchelder
4	Sandwich		T. Vazzano
4	Whitefield	6	R. Quinn, J. Berry, et al.
4		Hatch Plaza	J. Williams
4		Elm Brook Pk.	R. Woodward
10	Concord	Loudon Rd. fields behind PO	R. & M. Suomala,
			R. Woodward
3	Columbia	residence	D. & B. Killam
10	Concord	Birch St. community gardens	R. Suomala
5	Lee	off Riverside Farm Rd.	S. Mirick, D. Blezard
10	Dover	Bellamy R. WMA	M. Suomala
1	Concord	Loudon Rd. fields behind PO	R. & M. Suomala
eyed	Junco		
28	Bow	Albin Rd.	L. Denoncourt
27	Surry	near flood control dam	B. Harris, et al.
27	Chichester	Smith Sanborn Rd.	R. & M. Suomala
48	Northfield	Northfield census route	P. Hunt
60	Windham	Castle Hill Rd.	M. Harvey
50	Canterbury	Rt. 93, half mile off exit 18	M. Suomala
45	Gilsum	Hammond Hollow	M. Wright
nd Lo	ngspur		
		Loudon Rd., behind PO	M. Suomala
1		<i>,</i>	R. Quinn
1	Durham		R. & M. Suomala
			S. Mirick, J. Lawrence
			J. Stockwell
1	Sandwich	Whiteface Intervale	T. Vazzano
	-	Ambrose Gravel Dit	T. Vazzano, R. Bennett
			R. & M. Suomala
			J. Williams
			J. Williams M. Suomala
			K. & B. Folsom
			D. Donsker, M. Resch
2	кус	Ruggeu MUR	D. DOUSKEI, WI. KESCH
	110 82 29 20 75 50 20 4's Spa 1 1 1 1 1 7 7 1 4 4 4 4 4 10 5 10 1 3 10 5 10 1 8 20 20 75 50 20 75 50 20 75 50 20 1 1 1 1 1 1 1 2 7 5 50 20 75 75 50 20 75 50 20 75 50 20 75 50 20 75 50 20 75 50 20 75 50 20 75 50 20 75 50 20 75 75 70 20 75 75 75 70 20 75 75 70 20 75 75 75 70 75 75 70 1 1 1 1 1 1 1 1 1 4 4 4 1 1 1 1 1 1 1	110 Lebanon 82 Northfield 29 Northfield 29 Northfield 20 Dover 75 Concord 20 Concord 1 Campton -crowned Sparrow 1 1 Campton -crowned Sparrow 1 1 Campton -crowned Sparrow 1 1 Campton 0 Concord 3 Columbia 10 Concord 28 Bow 27 S	110LebanonBoston Lot Lake82NorthfieldNorthfield census route29NorthfieldNorthfield census route20DoverBellamy R. WMA75ConcordLoudon Rd. fields behind PO20ConcordLoudon Rd. residence1CamptonPerch Pond Rd. residence1CamptonPerch Pond Rd. residence1CamptonPerch Pond Rd. residence-crowned Sparrowfields & wetlands s. of Rt. 175A7RyeStar Island1Holdernessfields & wetlands4SandwichDiamond Ledge Rd.4HopkintonElm Brook Pk.10ConcordBirch St. community gardens5Leeoff Riverside Farm Rd.10DoverBellamy R. WMA1ConcordLoudon Rd. fields behind PO3Columbiaresidence10DoverBellamy R. WMA1ConcordLoudon Rd. fields behind PO28BowAlbin Rd.27Surrynear flood control dam27ChichesterSmith Sanborn Rd.48NorthfieldNorthfield census route60WindhamCastel Hill Rd.50CancerdLoudon Rd. fields behind PO1 </td

date	#	town	location	observer(s)	
Snow	Bunt	ing—continued			
11-18	19	Plymouth	Quincy Rd. airstrip	M. Suomala	
11-28	38	Lebanon	behind BJ's plaza	S. Sturup	
Rose-l	oreas	ted Grosbeak			
08-11	9	Northfield	Northfield census route	P. Hunt	
09-08	2	Ashland	Pemigewasset R. by White Mountain CC.	J. Williams	
09-15	2	Northfield	Northfield census route	P. Hunt	
09-25	1	Kensington	South Rd. residence, Rt. 107	G. Gavutis, Jr.	
Blue G	rosb				
09-23	1	Kensington	Dingman property, Bartlett Rd.	D. Finch	
Indigo	Bun	ting			
08-25	7	Northfield	Northfield census route	P. Hunt	
08-28	4		Pemigewasset R. along Rt. 3	J. Williams	
09-08	5	Ashland	Pemigewasset R. by White Mountain CC.	J. Williams	
09-08	2	Northfield	Northfield census route	P. Hunt	
10-06	1	Holderness	wetlands s of Rt. 175A	J. Williams	
10-08	2	Concord	Loudon Rd. fields behind PO	R. & M. Suomala, et al.	
10-10	1	Concord	Birch St. community gardens	R. Suomala	
10-12	2	Concord	Loudon Rd. fields behind PO	R. & M. Suomala, S. Mirick,	
10.10		** 11.		J. Lawrence	
10-12	1	Hollis	North Pepperell Rd.	S. Mirick, J. Lawrence	
11-11	1	Hanover	Mitchell Lane	V. & R. Lunardini	
Dickci		a 1 -			
09-15	1	Seabrook	Yankee Fisherman's Coop,	R. & M. Suomala, S. Mirick,	
		G 1	Hampton Harbor	J. Lawrence	-(
09-29	1	Stratham	Chapmans Landing	S. Mirick, J. Lawrence,	
10-06	1	Concord	Loudon Rd. fields behind PO	D. Finch, et al. M.& R. Suomala	
10-06	-	Concord	Loudon Rd. fields behind PO Loudon Rd. fields behind PO	M.& R. Suomala M. Suomala	
10-14	2 1	Kensington		D. Finch	
10-15	1	Concord	Dingman property, Bartlett Rd. Loudon Rd. fields behind PO	R.& M. Suomala	
Boboli	-				
воро іі 08-25	пк 4	Northfield	Northfield census route	P. Hunt	
08-25	8	Concord	Birch St. community gardens	R. Suomala	
09-20	5	Concord	Birch St. community gardens	R. Suomala	
09-20	1	Rye	Star Island	M. Suomala, R. Woodward, et al.	
10-08	11	Concord	Loudon Rd. fields behind PO	R. & M. Suomala, et al.	
10-24	1	Lee	off Riverside Farm Road	S. Mirick, D. Blezard	
Red-w	inge	d Blackbird			
10-02	150	Lancaster	along Rt. 3	R. Quinn, J. Berry, et al.	
10-07	300	Concord	Loudon Rd., behind PO	M. Suomala	
11-30	1	Concord	Loudon Rd. fields behind PO	R. Suomala	
Easter	n Me	adowlark			
10-06	2	Hopkinton	Elm Brook Pk.	R. Woodward	
10-26	1	Canterbury	field behind post office	R. Quinn	
Rusty	Black	cbird			
09-30	56	Windham	Castle Hill Rd.	M. Harvey	
10-03	70	Windham	Castle Hill Rd.	M. Harvey	
10-04	1	Hollis	Beaver Brook	A. & B. Delorey	

date	#	town	location	observer(s)
10-07	6	Concord	Horseshoe Pond	R. Suomala
10-10	129	Windham	Castle Hill Rd.	M. Harvey
10-11	1	Derry	Ballard Marsh	A. & B. Delorey
10-15	2	Exeter	Connor Farm, s. of Rt. 101, w. of Rt. 87	G. Gavutis, Jr.
10-17	2	Kensington	South Rd. residence, Rt. 107	G. Gavutis
11-06	1	Gilmanton	Currier Hill Rd.	J. Stockwell
11-11	1	Concord	W. Portsmouth St.	R. & M. Suomala
11-14	1	Kensington	South Rd. residence, Rt. 107	G. Gavutis, Jr.
		rackle		
08-31		Dover	Bellamy R. WMA	M. Suomala
09-02		Northfield	Northfield census route	P. Hunt
09-15		Northfield	Northfield census route	P. Hunt
		Deerfield	Mountain Rd. Ext.	C. & J. Carr
10-29		Deerfield	Mountain Rd.	H. Chary
		Portsmouth	Great Bog blackbird roost	S. Mirick
11-24	1	Hampton	Hampton Beach St. Pk.	R. & M. Suomala
		ded Cowbird		
09-02		Northfield	Northfield census route	P. Hunt
09-21	200	Northfield	Northfield census route	P. Hunt
11-21	1	Hanover	Etna Village	K. Kluge, T. Rosenmeier
Orch	ard Oı	riole		
08-11	1	Rye	White & Seavey Is., Isles of Shoals	J. Kanter, E. Masterson, S. Mirick, R. Suomala
Baltir	nore (Driole		
08-06	5	Kensington	South Rd. residence	G. Gavutis, Jr.
08-11	12	Northfield	Northfield census route	P. Hunt
08-25	10	Kensington	South Rd. residence	G. Gavutis, Jr.
09-29	7	Rye	Star Island	M. Suomala, R. Woodward, et al.
10-05	1	Durham	Foss Farm	R. Suomala
10-10		Windham	Castle Hill Rd.	M. Harvey
11-28	1	Rye	West Rd. residence	B. & H. Blanchard
		•	· · · · · · · · · · · · · · · · · · ·	
	bird s	•	Sauth D.J. mailance Dt. 107	C. Countin
	2000	Kensington	South Rd. residence, Rt. 107	G. Gavutis
	11000 4000	Salem Portsmouth	Rt. 28 & North Policy St. jct. Great Bog blackbird roost	M., J. & D. Harvey S. Mirick
			Great Dog Diackond roost	5. WHICK
•	le Finc		Down, Stroom Dd	E Nielsen
08-23	9 2	Pittsburg	Perry Stream Rd.	E. Nielsen J. Williams
10-13		Plymouth	Fairgrounds Rd. by Loon Lake Brook	J. vv1111a1115
	Crossb			
11-30	2	Sandwich	Stevenson Hill Rd.	R. Ridgely
		ged Crossbill		
08-18		Pittsburg	East Inlet Rd.	E. Nielsen
08-20		Pittsburg	Metallak Rd.	E. Nielsen
08-22		Pittsburg	Deer Mountain Rd.	E. Nielsen
08-23		Pittsburg	Perry Stream Rd.	E. Nielsen
09-01	1	Plymouth	old Fairgrounds	J. Williams
10-02	2	Beans Grant	Mizpah Spring area	M. Suomala, J. Smith

date	#	town	location	observer(s)
Comm	on R	edpoll		
10-22	1	Kensington	South Rd. residence, Rt. 107	G. Gavutis
Pine S	iskin			
08-18	4	Pittsburg	Metallak Rd.	E. Nielsen
10-14	1	Rye	Odiorne Pt.	S. Mirick
Ameri	can (Goldfinch		
09-19	70	Concord	Birch St. community gardens	R. Suomala
10-14	35	Kensington	South Rd. residence, Rt. 107	G. Gavutis
Evenin	g Gr	osbeak		
08-12	1	Canterbury	Baptist Hill Rd.	R. Quinn
08-19	3	Hanover	Smith Rd.	S. Sturup
08-20	2	Kensington	South Rd. residence	G. Gavutis, Jr.
09-01	4	Sandwich	Diamond Ledge Rd.	T. Vazzano
11-05	4	Benton	US Forest Service road	J. Williams, J. Neely
11-18	1	Gilsum	Hammond Hollow	M. Wright
11-19	4	Sandwich	Diamond Ledge Rd.	T. Vazzano



White-winged Crossbill by Alan Delorey

Reports for the following species were received in Summer 2002 but not listed.

Mute Swan American Black Duck Ring-necked Pheasant Ruffed Grouse Baird's Sandpiper Herring Gull Great Black-backed Gull Great Horned Owl Barred Owl Belted Kingfisher Hairy Woodpecker Pileated Woodpecker Least Flycatcher Great Crested Flycatcher Blue Jay American Crow Black-capped Chickadee Tufted Titmouse Veery Northern Mockingbird Savannah Sparrow - Ipswich subsp. Northern Cardinal House Finch

Sightings of the species listed above occurred in average numbers at expected locations, were discussed in the summaries, or are escaped exotics.

Jayne Allard Widge Arms Jenny Ashlev Jeannine Ayer Bertram Becker Jim Berrv Bud Blanchard **Bob Bradlev** Chris Carr Hank Chary Tom Chase Robert Crowley Phyllis Curtiss Alan Delorey Barbara Delorey Laura Deming Larry Denoncourt Jane Doherty David Donsker Susan Edwards Davis Finch Kenneth Folsom Kellen Freeman George Gavutis, Jr. David Govatski Ann Hammond **Bill Harris** Michael Harvey Dan Hayward Pam Hunt Cheryl Johnson Lewis Kibler David Killam John Kirk

Karen Kluge Virgil Lunardini Iain MacLeod Chris Martin Stephen Mirick Erik Nielsen Pat Niswander Greg Prazar Robert Quinn Jim Raynes Judy Romano Brenda Sens James Smith **Ruth Smith** Dot Soule Peter Stettenheim J. R. Stockwell

Stefan Sturup Larry Sunderland Mark Suomala Rebecca Suomala Joseph Szafran Bill Taffe Jean Tewksbury Mark Turner Sandra Turner Tony Vazzano Robert Vernon John Williams Carla Wirzburger Rob Woodward Mary Wright

all Hawkwatch 2002

by Susan Fogleman

Although the total number of hours invested by New Hampshire hawkwatchers this season was considerably lower than in recent years, many observers did reap some rewards for their efforts. Readers of the NorthEast Hawk Watch Report and Hawk Migration Studies will see that there was a big flight of Broad-winged Hawks in New England on September 17, with a considerable "echo" the following day. Several sites picked up part of those big flights. Numbers were low on Blue Job for these dates, but that may be more reflective of scheduling: observers were present in the morning but not in the late afternoon, when the bulk of the flights took place at other sites.

Robert Vallieres is to be commended for his efforts at Little Round Top—he logged over 64 personal hours! The Weeks State Park (Prospect Mountain) folks are often rewarded with quality views rather than quantity as they continue to contribute to our knowledge about migration in the northwestern part of the state. Twenty-eight Bald Eagles were recorded migrating this fall, twelve of those at Little Round Top. No Golden Eagles were reported.

The complete table of hawk totals from all sites is presented on the following page. As this was written, those attending the Hawk Migration Association conference in Texas will be learning about efforts in the works for designing standardized watch protocols. Electronic reporting of data via HawkCount is about to become the standard method, eliminating the need for mailing data sheets to editors. Data gathered by this means will be used in developing a Raptor Population Index through joint efforts between Hawk Mountain Sanctuary scientists and the Hawk Migration Association of North America. Stay tuned!

Susan Fogleman serves on the Boards of Directors of the Hawk Migration Association of North America (HMANA) and of NorthEast Hawk Watch (NEHW). She is also the New Hampshire and Maine Coordinator for HMANA watch efforts and data analysis.

Vol. 21, No. 3 • New Hampshire Bird Records

Reporters for Fall 2002

Date	Location	Hours	TV	OS	BE	NH	SS	СН	NG	RS	BW	RT	AK	ML	PG	UA	UB	UF	UE	UR	Total
8/27	Prospect	1.0									1	1									2
9/2	Prospect	1.5	35																		35
9/5	Prospect	3.0		1																	1
9/5	LRTop	5.0	5		1		1				6									5	18
9/5	Blue Job	4.0	4				1	1				3	2								11
9/6	Prospect	2.0									1		1								2
9/6	LRTop	4.0								1	14				1	1				6	
9/7	Prospect	3.0				1	1				4										6
9/8	Prospect	3.0																			0
9/9	LRTop	5.0	7									2								2	
9/10	Interlakes	2.0	/	2			1	1			11	2					3				18
9/10	LRTop	3.0		-			1	1			7	1					5			2	10
9/10	LRTop	2.0	11	3			3				/	1	1							6	24
	Interlakes		11	3			3 1				1									0	24
9/11		2.0			1							1	2					1			
9/12	Prospect	4.0			1		1	,			43	1	2					1			49
9/12	Interlakes	5.0	6	3	2		4	1			8	1									25
9/12	Blue Job	5.0		5							11		2					1			19
9/12	Uncanoonuc	8.5	11				2				3										16
9/13	Prospect	1.8																			0
9/13	Interlakes	1.0	2		1		1	1			1										6
9/13	LRTop	4.0	7	6						5	8				1					2	29
9/14	Prospect	5.0					2				59									2	63
9/14	Blue Job	7.0	17	13	2	1	9	3		1	547	6	11	5		5	4	1	1	1	627
9/14	Crotched	7.0		25	1	4	10	5		1	512		7	1		2					568
9/14	Pack Mon	7.0		14		2	5				220		5	3							249
9/17	Prospect	3.3	1								2										3
9/17	LRTop	5.0	5	1		3	4			5	607	11	4			2					642
9/17	Gould Hill	5.3	4		2	7		3			103	3				1	15			8	146
9/17	Blue Job	6.5		4	2		11	1			184		1								203
9/17	Fort Mtn	5.6	1	9	2	2	11				2055		3							1	2084
9/17	Uncanoonuc	8.0	17	1				1			6										25
9/17	Pack Mon	8.5		11	2		17	3			1939	2	4								1978
9/18	Prospect	3.0		1	1		2				4									2	10
9/18	Sug Hill	1.5									1		1								2
9/18	Blue Job	1.0	14	8	1	4	11	1	1		583		15	5		2					645
9/18	Pack Mon	9.0	2	9	2	2	5	3	•		2528		3			1					2555
9/19	Prospect	3.0					1				2520					- 1					1
9/19	LRTop	6.8	11	5	2	1	3				475	8			1					6	
9/20	Blue Job	6.0	17	3	2	- 1	1				475	2	8	1	1						41
9/20 9/22	LRTop	2.0	17	5			7				18	2	- °		1			-	-		30
9/22 9/23	LRTop	3.0	3	1	1	1	10				69	8			1	2	1			3	<u> </u>
9/23 9/24	LRTop	3.0	12		1	1	3		1		108	3				2	1			4	133
9/24 9/25	LRTop	4.0	12	1			1		1		108	2		2		2				4	37
			19	2			6	1	1	2		2				1				7	
9/26	LRTop	4.0			2	1	0	1		2	17	1		1	6	1		1		- 7	54
10/2	LRTop	3.0	2	3		1	11		1			1				2		1			11
10/3	LRTop	3.0	1	6	1		11		3			7		4	4			1			38
10/8	LRTop ALS	3.0 192.1	2 223	137	2 28	2 32	3 149	25	2 10	1 16	10177	2 66	70	2 24	14	21	23	1	1	57	18 11080

New Hampshire 2002 Autumn Hawk Flight Data

TV—Turkey Vulture

OS—Osprey

BE—Bald Eagle

NH-Northern Harrier

SS-Sharp-shinned Hawk

CH—Cooper's Hawk

NG—Northern Goshawk RS—Red-shouldered Hawk BW-Broad-winged Hawk

RT-Red-tailed Hawk

AK—American Kestrel

ML—Merlin

PG—Peregrine Falcon

UR-Unidentified raptor

RL-Rough-legged Hawk (none seen)

GE—Golden Eagle (none seen)

Blue Job Mountain, Strafford/Farmington Crotched Mountain, Francestown Fort Mountain, Epsom Gould Hill, Hopkinton Interlakes Elementary School, Meredith LRndTop—Little Round Top, Bristol Pack Monadnock Mountain, Miller State Park, Peterborough Mt. Prospect, Weeks State Park, Whitefield Sugar Hill Uncanoonuc Mountains, Goffstown

Answer to the Summer 2002 Photo Quiz

by David Donsker

dentifying birds with simple plumages simply isn't simple. This issue's Photo Quiz bird is the epitome of simplicity. It really has only one relatively distinct plumage characteristic: a pale supercilium or eyebrow, over its uniformly black eye. That's about it. There are no streaks, stripes, bars, crests, or other strong markings.



See end of article for photo identification.

Where can we start? It goes without saying that this small creature is a passerine or perching bird. Its very plainness is, in itself, a type of field mark. It eliminates a host of strongly featured birds and leaves us with a relatively small pool of potential contenders: small flycatchers, vireos, wrens, kinglets, and some warblers and finches.

Despite its rather plain appearance, there are other subtle features that can aid in the identification of this species. Its bill is stout, cylindrical, and proportionally short. Its legs are short. The underparts are uniformly pale and contrast slightly with the somewhat darker upperparts. The space between the eye and the base of the bill, the lores, is dark. A very important feature to look for when identifying small birds is the presence or absence of wing bars. This bird has none.

Although some female finches and buntings are rather plain, all have short conical bills that are different in shape from the bill of this bird. Similarly, even our plainest wrens all have at least some faint barring on the wings and relatively longer, thinner bills that are slightly downcurved, quite unlike this bird's bill.

Neither of our kinglets quite matches this bird. Ruby-crowned Kinglet has a pale eye ring, not a pale eyebrow. Golden-crowned Kinglet has a pale supercilium but has a contrasting black lateral crown stripe above the eyebrow. Both have shorter, smaller, dark bills and fairly prominent wing bars.

Some of our small flycatchers deserve fleeting consideration. But those most likely to be confused with this bird are in the genus Empidonax. All of these have distinct wing bars and lack the pale eyebrow of our bird. Additionally, these flycatchers characteristically sit in a vertical or upright posture unlike the horizontal one assumed by this bird.

Some species of warbler are very plain and share some of the field marks shown by the bird in the photograph. This is especially true for those warblers, often females and immatures, which lack streaks or wing bars and add to the confusion of bird identification during fall migration. Of particular interest is Tennessee Warbler, which has a pale eyebrow, dark lore, and a dark postocular (behind the eye) stripe much like the illustrated bird. But in Tennessee Warbler, the postocular stripe is fine and narrow,

much thinner than that shown on our bird. More importantly, warblers have thin, sharply pointed bills. The bill on this bird is stout and rounded towards the tip, particularly along the upper edge, or culmen.

In the final analysis, bill shape is a key feature in properly assigning this bird to its appropriate family. It is a vireo, a member of a family of small, stocky perching birds confined to the New World that all share rather drab and subtle plumage. They prefer dense bush or broadleaf trees, where they feed on berries and glean leaves for adult insects and larvae. Their bills are stout and cylindrical with a slightly hooked tip.

Seven species of vireo have been found in New Hampshire. The five regularly occurring vireos are Red-eyed, Philadelphia, Warbling, Yellow-throated, and Blueheaded. The two casual or accidental species are White-eyed and the much rarer Bell's. The four latter species all have wing bars and "spectacles," which are pale eye rings that are continuous with a short, pale supraloral line that extends from the upper front of the eye ring to just above the base of the bill. The wing-bars and "spectacles" are least defined in Bell's Vireo, but they are there, nonetheless. Our mystery bird, which lacks both of these features, cannot be any of these species.

The three species of vireo that lack wing bars are rather similar in appearance. Perhaps the most distinctive is Red-eyed Vireo. In addition to the pale eyebrow seen in our bird, it also has a dark line that forms the upper border of the brow and separates it from a contrasting gray crown. This distinctive field mark is not present on the bird in the photograph. Red-eyed Vireo has a proportionally longer bill than the one on the mystery bird. Although the red iris is not a useful feature in the field, in this close-up image it would contrast with a darker pupil, thus giving the eye an appearance that is different from the uniformly dark, beady-eyed look of this bird.


Philadelphia and Warbling Vireos are both small, plain-winged vireos that are very similar in appearance to one another. The best way to distinguish these two species cannot be appreciated here: they have completely different voices. Warbling Vireo, as its name suggests, has a languid, warbling voice similar to that of Purple Finch or House Finch. Philadelphia Vireo's voice, by contrast, is extremely similar to the monotonous robin-like voice of Red-eyed Vireo, but is less frequently repeated, slower, and of slightly higher pitch. It is said of Philadelphia Vireo that it "looks like one vireo and sings like another."

If the birds are seen well enough, as in this photograph, an excellent distinguishing field mark is the lores. In Philadelphia Vireo the lores are dark, in Warbling Vireo, pale. This gives Warbling Vireo a "surprised," blank-faced look. Other subtle differences include the tone of the crown and remiges, or flight feathers, of the wings. Warbling Vireo has nearly uniform upperparts and wings. In Philadelphia Vireo the crown is slightly darker than the nape and back and the remiges are dark. Although this cannot be resolved in a black-and-white photograph, Warbling Vireo, even young fall birds with their strongly yellowish underparts, are whitest in the lower throat and upper breast. This area is the most intensely yellow zone of the underparts in Philadelphia Vireo, even in pale individuals.

This small, plain-winged vireo with its pale supercilium that lacks a dark upper border, subtly contrasting crown, and dark lores is a Philadelphia Vireo.

This species is an uncommon fall and rare spring migrant in New Hampshire. In the fall, it can be found from late August to early October, with peak incidence in early to mid-September. Although it may be encountered anywhere within the state during fall migration, Odiorne Point State Park is a fairly reliable locality. It breeds in Canada from northeastern British Columbia east to central Quebec and the Maritimes and in the northern U.S. from North Dakota to northern New England. This species is a rare to uncommon breeder in the North Country and the White Mountains of New Hampshire. It prefers woodland edges, young deciduous growth (especially aspen, birch, and cherry) and willow/alder thickets at the edges of lakes, streams, and rivers. Finding and identifying this species on its breeding grounds or during fall migration is always greatly satisfying.

> The portrait of a Philadelphia Vireo on page 45 was obtained by Garth McElroy on September 15, 2002, in Gilmanton, New Hampshire.



Answer in the next issue of *New Hampshire Bird Records*. For the answer to the Summer 2002 photo quiz see page 45.

Spotlight on Pomarine Jaeger (Stercorarius pomarinus)


by Eric Masterson

Background

Pomarine Jaeger is the largest of the jaegers and is more pelagic than the more commonly seen Parasitic Jaeger. It is named for a lid-like keratin scale on the bill: "pomatos" and "rhinus" are taken from the Greek for lid and nose, respectively. "Jaeger" is taken from the German word "jager," which means "to hunt" and reflects the feeding habits and behavior of these birds.

Breeding Status

Pomarine Jaeger has the most restricted breeding range of the three jaegers in North America. It breeds from northern Alaska east to Northern Quebec and southern Baffin Island.



Occurrence in New Hampshire

There are 19 reported occurrences of Pomarine Jaeger in New Hampshire between 1965 and 2002 (Figure 1). It has been reported primarily in fall, with most records occurring in September (Figure 2). There are a smaller number of spring records, and four intriguing inland records:

Powwow River, Kingston on October 26 & 27, 1969

Lake Winnipesaukee on June 12, 1974

Squam Lake on June 24-27, 1976

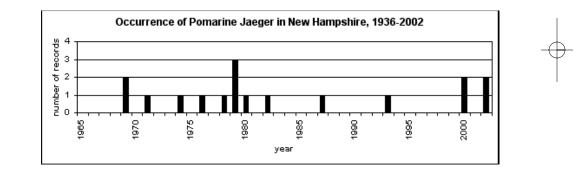
Little Round Top in Bristol on a September 6, 1993 hawkwatch.

Of the remaining 15 sightings, nine were observed from the coast and six were observed offshore (Figure 3).

Comments

Pomarine Jaeger has occurred once every two-and-a-half to three years in the period under consideration. The pelagic nature of this species is likely a contributing factor to its rarity when compared to the Parasitic Jaeger which is more frequently seen from the coast. As with the European populations of this species, there is some overland migration, and Pomarine, Parasitic, and Long-tailed Jaegers have been observed on Lake Champlain in migration. New Hampshire's fall reports occur during their migration period but the inland June records are more difficult to explain. Jaeger reproductive success and consequent abundance seem to be affected by fluctuations in rodent populations on the breeding grounds. When prey is scarce, productivity is reduced, and some birds have been observed leaving the breeding grounds early. This could cause fluctuations in both the abundance and timing of occurrence of Pomarine Jaeger in New Hampshire waters.

Figure 1. Occurrence of Pomarine Jaeger by year in New Hampshire





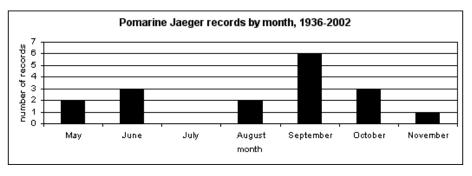
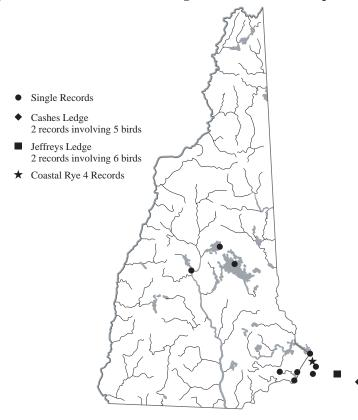


Figure 3. Location of Pomarine Jaeger records in New Hampshire



References and Data Sources

Bulletin of New England Bird-life, 1936-1944. New England Museum of Natural History, Boston.

Gruson, E. 1972. Words for Birds: A Lexicon of North American Birds with Biographical Notes. Quadrangle Books. 305 pp.

Murin, T. and B. Pfeiffer. 2002. *Birdwatching in Vermont*. University Press of New England. 192 pp.

New Hampshire Audubon Quarterly, 1961-1976. Audubon Society of New Hampshire, Concord, New Hampshire.

New Hampshire Bird News, 1951-1960. Audubon Society of New Hampshire, Concord, New Hampshire.

New Hampshire Bird Records and archives, circa 1960 through 2000. Audubon Society of New Hampshire, Concord, New Hampshire.

Records of New England Birds in Massachusetts Audubon Society Bulletin, 1945-1955. Massachusetts Audubon Society, Concord, Massachusetts.

Records of New England Birds, 1956-1960 and 1964-1968. Massachusetts Audubon Society, Concord, Massachusetts.

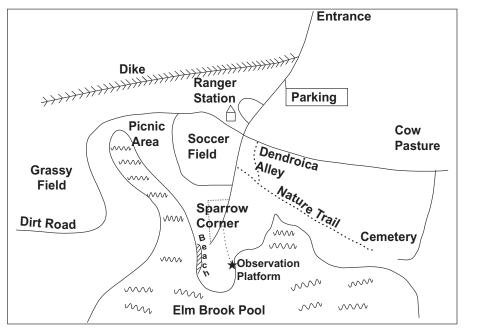
Veit, R.R. and W.R. Petersen. 1993. *Birds of Massachusetts*. Massachusetts Audubon Society, Lincoln, Massachusetts. 514 pp.

Birding Elm Brook Park

by Rob Woodward

A good autumn birding location should have lakes and ponds for waterfowl, woods for confusing fall warblers, and a big sky for scanning for raptors. Elm Brook Park in Hopkinton is just such a place. Managed by the U.S. Army Corps of Engineers as part of the vast Hopkinton-Everett Flood Control Project, the park comprises several hundred acres out of a total of over 8,000 acres under the Corp's jurisdiction in this immediate area. Constructed in 1962, the Flood Control Project was designed to protect adjacent towns from flooding by the Contoocook River. Like many Corps projects, a portion of the area is set aside as a park for public recreation. Heavy rains and snowmelt may cause large parts of the park to be inundated in the spring, but no such barriers hinder the fall visitor.

Every year, the Capital Area Chapter runs a field trip to Elm Brook in September or October to take advantage of the diversity of habitats available in one location. We usually begin by walking through the entrance and stopping at the first open grassy area on the right. The sumac bushes and surrounding trees are reliable for Eastern Bluebirds, Ruby-crowned Kinglets, and Yellow-rumped Warblers. One year we watched for over an hour as one particular tree displayed dozens of birds of perhaps eight or ten species.



If you can pull yourself away, continue walking down the paved road and turn left at a dirt service road. You are about to enter the best area in the park to search for migrant warblers, "Dendroica Alley." The short trees along this road offer good

opportunities to search for mixed-species, foraging flocks, such as Black-throated Green, Magnolia, Blackpoll, and Nashville Warblers, along with vireos, flycatchers, and tanagers.

A large cow pasture at the end of this road often harbors Palm Warblers in October. Keep your eye on the sky for passing raptors and low-flying Turkey Vultures, who occasionally roost in the nearby pine trees. Be aware that this field is beyond the boundaries of the park and is favored by pheasant hunters, who once showed us their trophies and offered us pheasant tail feathers as souvenirs!

You may return to the park either by walking back down the service road or by taking the interpretive nature trail through the woods. To get to the nature trail, turn left down the dirt road soon after leaving the cow pasture. You will come to the site of an old cemetery that had to be relocated when the Flood Control Project was built. The nature trail is accessible from the other side of the graveyard and across the stream. The Corps has placed several interpretive markers along the trail that describe the natural history of these woods. Part of it is handicapped accessible.

At the end of the trail, walk down the paved road and keep to the left, where you will come to an observation platform that overlooks part of Elm Brook Pool. This is an ideal location from which to scope the lake for waterfowl, such as Wood Duck, Common Merganser, Ring-necked Duck, Green-winged Teal, and Pied-billed Grebe.

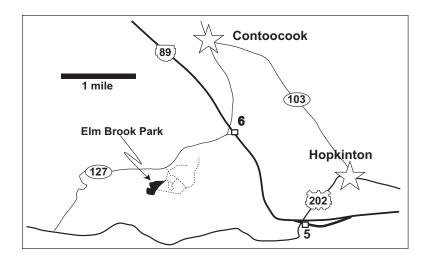
Return to the road and check the beach and surrounding grassy area for shorebirds such as Spotted Sandpiper, Killdeer, and Black-bellied Plover. The lawn behind the beach is a reliable site for White-crowned Sparrow. In October 1998, two Great Egrets perched in the trees on the far side of the lake. Search the patch of weeds between the paved road and the adjacent grassy area. "Sparrow Corner" can be full of sparrows, such as Song, White-throated, Savannah, Swamp, White-crowned, and Lincoln's Sparrows.

A walk through the picnic area under the tall pine trees will undoubtedly turn up more migrant warblers, flycatchers, and kinglets. You may find sparrows, Killdeer, and blackbirds in the adjacent soccer fields. Check the large dike for American Pipit in an area that may remind them of their treeless tundra habitat. Continue walking the dirt road that leads out to a large grassy field. Members of a model airplane club regularly ply their noisy hobby at the far end of this field. Eastern Meadowlarks pass through here on migration, while the wet areas often hide Wilson's Snipe. Here is your chance to search for Ospreys and other raptors in the open sky above. The tall pines are worth checking for owls, or at least their pellets on the ground below the trees.

A walk along the top of the dike can be productive for raptors and ravens and, in late fall, Snow Buntings. The view of the lake and surrounding area is impressive. Access is recommended only from the park entrance road just before the parking lot.

By now you are ready for a rest and a snack. Pull up a chair on the deck of the new ranger station overlooking the soccer fields. One year we saw many Ospreys, Sharp-shinned Hawks, Broad-winged Hawks, and Turkey Vultures pass in a short time.

Autumn is a great time of year to visit Elm Brook Park. A diversity of habitat, open space, and a well-maintained facility combine to make this a recommended destination for an excellent day of birding. Songbirds, shorebirds, waterfowl, and raptors are regular migrants that will easily fill your checklist when you visit this Concord-area hotspot.



To reach Elm Brook Park in Hopkinton, take Exit 6 off I-89 and drive south on Route 127 for one mile. Turn left at the sign and drive straight down the access road to the parking lot. There is a small admission fee to the park in season. You may enter the park even when the fee station is closed after hours and off-season.

Rob Woodward is the former president of the Capital Area Chapter and is an active field trip leader for the chapter. He lives and works in Concord and regularly birds Concord-area hotspots.

Ten Years of Banding for MAPS in New Hampton



John P. Merrill banding an Ovenbird

by John P. Merrill

The 2002 season was my tenth year of banding for MAPS (Monitoring Avian Productivity and Survivorship). MAPS is a project run by the Institute for Bird Populations to analyze bird-banding data collected during the breeding season to identify trends in bird populations. My bird-banding location is off Old Bristol Road in New Hampton. It is a 16-acre wood lot of mixed hardwoods and softwoods with a 100foot powerline right-of-way across the northern end. Banding is done using ten 12-meter mist nets in the same location each year. Banding is for six hours, starting within an hour of sunrise and done on any one day of a ten-day period. There are seven ten-day periods from May 31 until August 8.

In ten years we have banded 343 birds of 36 species with 95 recaptures.

Top ten species banded	New	Recaptures *	Recaptures from previous years**
Ovenbird	82	35	17
Wood Thrush	50	17	17
Black-capped Chickadee	24	4	3
Veery	23	17	12
Hermit Thrush	21	4	
Chestnut-sided Warbler	15	5	2
Black-throated Blue Warbler	13	1	
Red-eyed Vireo	12	2	2
Blue Jay	10		
Downy Woodpecker	9		

* Total birds recaptured during the 10 years.

** Birds recaptured one or more years after initial banding.

Outstanding recaptures:	Banded	Age	Recap.	Age (years)
Black-capped Chickadee	8-17-94	AHY	6-10-00	7+
Red-eyed Vireo	7-30-97	AHY	6-01-02	6+
Ovenbird	6-01-95	AHY	5-29-96	2+
			6-04-97	3+
			6-09-01	7+
			6-19-02	8+

AHY - After Hatch Year

These are probably not record ages, but it is nice to know that some are living to a good old age. The Red-eyed Vireo and the Ovenbird migrate to South America. That is a lot of travel for little birds!

Probably the best bird banded was a Pileated Woodpecker banded 7-30-97, a hatching-year female.

A list of birds encountered, **but not necessarily banded**, on the area was also kept. A total for ten years was 71 species.

9 Regular Breeders	Every year.
16 Usual Breeders	More than half of the years.
17 Occasional Breeders	Less than half of the years.

I would like to thank my helpers: Connie Johnson, who holds a subpermit under me, has helped off and on over the ten years. Kyle Libby has helped run nets for the past four years and has learned to take the birds out of the net. Kyle is thirteen now. Emily Gatehouse has helped run nets this year. We use two-way radios so they can call if they find a bird in a net.

John Merrill has held a federal banding permit since 1960 and a mistnet permit since 1971. He lives in Center Harbor.

Pawtuckaway State Park Breeding Bird Atlas

by Pam Hunt

Most readers of *New Hampshire Bird Records* are probably unfamiliar with the Audubon Society of New Hampshire's "Biodiversity Conservation Project." One goal of this project is to train volunteers to inventory all manner of flora and fauna on the state's conservation lands in order to collect data that may be valuable in the future management of these lands. After a pilot year on a number of Audubon sanctuaries,

Evening Grosbeak by Andrea Robbins

where work continues, we expanded the project to Pawtuckaway State Park in 2002. Pawtuckaway was chosen because it was also the site of plant and natural-community inventories being conducted by the New Hampshire Natural Heritage Inventory, a division of the New Hampshire Department of Resources and Economic Development. Between these two efforts, we are likely to have a very good idea of the park's biodiversity.

Many birders, of course, are already aware of Pawtuckaway's avian diversity. It is the only known breeding site for Cerulean Warblers in the state, has hosted Acadian Flycatchers for several years, and is home to a

diverse mix of northern and southern species such as Common Ravens, Evening Grosbeaks, Louisiana Waterthrushes, and Blue-gray Gnatcatchers. There is also a diverse mix of wetlands, ranging from small beaver ponds to Pawtuckaway Lake itself. An intensive survey effort amid such diversity had the potential to turn up some very interesting things indeed.

With all this in mind, I recruited a dozen volunteers and assigned teams of two volunteers each to six of Pawtuckaway's seven "management units." Their task was simple: visit their assigned area several times during the breeding season and document breeding bird activity using the techniques of the *Atlas of Breeding Birds in New Hampshire*. For those of you unfamiliar with atlasing, the basic approach is to use bird behaviors as indicators of their breeding status, ultimately determining each species to be a "Possible," "Probable," or "Con-

firmed" breeder (in increasing order of certainty).

After almost 500 person hours in the field, these teams turned up an impressive 88 species for the park, 42 of which were confirmed breeders. Most management units contained 60-70 species, a testament to both the observers' tenacity and the rich diversity of forest and wetland habitats at Pawtuckaway. There is certainly not space here to go into the details, so a sampling of highlights will have to suffice. Of those 88 species, 43 were found in five or more management units, and 19 in only one or two. The latter species were either secretive (Whip-poor-will), habitat-specific (Common Loon), or downright rare (Acadian Flycatcher).



Common Raven by William E. Davis

When you look at the data as a whole, Pawtuckaway's reputation as a meeting place for southern and northern species is well-deserved. The Acadian Flycatcher mentioned above was near the site where this southern species has occurred for several years, and which represents the only locality in the state. Not too far away as the crow flies, a pair of Evening Grosbeaks started building a nest, although they apparently did not rear any young in it. This latter sighting represents the southeastern-most nesting record in the state. Pawtuckaway's famous Cerulean Warblers were found in three management units, all in the northwest corner of the park. Between four and six males were resident, but no evidence of breeding was observed (this species was confirmed breeding here in 1995 and 1996).

Southern species that are more widely distributed include Yellow-throated Vireo and Blue-gray Gnatcatcher, with a couple of Red-bellied Woodpeckers thrown in for good measure. Representing the north were Blackburnian Warbler, Darkeyed Junco, and Northern Parula. The latter, like the Evening Grosbeaks, was observed in the act of nest-building, thus earning the park honors as the state's southernmost nesting site for this species as well. Some other "cool finds" from the summer of 2002 include a small heronry in the northeast corner of the park. These nests are probably the source of the numerous Great Blue Herons found feeding in various beaver ponds. Whip-poor-wills were heard in the southwest corner when that management unit's team made good use of the park's camp-

Yellow-throated Vireo by Andrea Robbins

Soundary Polymonia

ground for a weekend. Red-shouldered Hawks, a species of conservation concern in New Hampshire, were reported more often than either their Red-tailed or Broadwinged relatives. Two pairs of loons nested on Pawtuckaway Lake.

I could go on and on, but space is obviously limited. We hope this project will be expanded to other state lands in 2003, so if you're interested in participating please let me know. In addition, it is worth pointing out that projects such as this are closely tied to New Hampshire's new Important Bird Area program (see the Winter 2001-02 issue of *New Hampshire Bird Records*). Potential IBAs will need to be surveyed if data are not already available, and anyone interested in volunteering for such surveys would be welcomed with open arms. It is through projects such as these that our birding avocation can provide important data for conservation, and besides, it gives you an exciting birding project during those summer "doldrums" between spring and fall migration!

Pam Hunt is the Spring Editor of New Hampshire Bird Records and coordinates the Important Bird Area Program and Biodiversity Conservation Project for the Audubon Society of New Hampshire.

	NHBR	Subscripti	on Fo	orm	
□ I would like to subscribe to <i>NH Bird Records</i> .					
□ ASNH Member \$14.00 □ Non-member \$20.00					
		e annually in Octobe sues published in the	•		
□ I would like to join ASNH and receive <i>NH Bird Records</i> at the member price.					
🗅 F	amily/\$45	□ Individual/\$30	🗅 Seni	ior/Teacher/Student/\$18	
Name:	Phone:				
Address:					
Town:		St	ate:	Zip	
				with navment to.	
Make check	k payable te	o ASNH and return	tnis jorm	<i>wun puymeni i</i> 0.	
Make chec		o ASNH and return mbership Departmen	•	, with payment to.	

Abbreviations Used

ASNH	Audubon Society of NH	Rd.	Road
BBC	Brookline Bird Club	Rt.	Route
BBS	Breeding Bird Survey	SF	State Forest
CA	Conservation Area	St. Pk.	State Park
CC	Country Club	SPNHF	Society for the Protection of
FT	Field Trip		NH Forests, Concord
L.	Lake	T&M	Thompson & Meserves
LPC	Loon Preservation Committee		(Purchase)
NA	Natural Area	WMA	Wildlife Management Area
NHBR	New Hampshire Bird Records	WMNF	White Mountain National
NHRBC	NH Rare Birds Committee		Forest
NWR	National Wildlife Refuge	WS	ASNH Wildlife Sanctuary
PO	Post Office	~	approximately
R.	River		

Rare Bird ALERT 224-9900 Available twenty-four hours a day! Also online at www.nhaudubon.org

Nonprofit Org. US Postage **PAID** Permit No. 522 Concord, NH



Return Service Requested

¢